PIER 42

- Antonio Marine

Located along the East River, from Montgomery St to Jackson St, in the borough of Manhattan

9 MARCH 2020 MNLA, NYCEDC, LMDC, NYC PARKS

- 1. MASTER PLAN AND EXISTING CONDITIONS
- 2. PHASE 1B SITE PLAN AND MATERIALS
- 3. PHASE 1B PLAYGROUND
- 4. PHASE 1B COMFORT STATION
- 5. INTERIM PIER DECK SITE PLAN & MATERIALS
- 6. SCHEDULE
- . APPENDIX: RESILIENCY & SUSTAINABILITY





COMMUNITY BOARD #3 MEETINGS

7/27/2017: Added programming for the playground and comfort station 9/14/2017: Presented the conceptual park design 5/10/2018: Presented the design for PDC Preliminary Approval 7/12/2019: Presented updated design for PDC Final Approval 2/13/2020: Presented the Interim Pier Deck design



STAKEHOLDER ENGAGEMENT PROCESS

CB3 Meeting #1 ······	Ju
Pier 42 Walking tour w/ community ······	Se
CB3 Meeting #2: LISTENING PROGRAMMING ······	Oc
CAAAV Meeting ······	De
CB3 Meeting #3: LISTENING PROGRAMMING ······	Jar
Seward Park Coop ······	Jar
Local High Schools ······	Jar
NYCHA Houses: LaGuardia, Vladeck, Baruch and Rutgers	Fe
Lower East Side Ecology Center ······	Fe
Blueway Plan, WXY architecture + urban design	Fe
PS 134	Fe
CB3 Meeting #4: MASTER PLAN CONCEPTS ······	Ma
CB3 Meeting #5: THE MASTER PLAN ······	De
PDC Conceptual Meeting	Jar

ne 27, 2012 ptember 30, 2012 tober 4, 2012 cember 16, 2012 nuary 23, 2013 nuary 28, 2013 nuary 31, 2013 bruary 5, 2013 bruary 5, 2013 bruary 15, 2013 bruary 27, 2013 ay 9, 2013 cember 5, 2013 nuary 6, 2014

- 1. MASTER PLAN AND EXISTING CONDITIONS
- 2. PHASE 1B SITE PLAN AND MATERIALS
- 3. PHASE 1B PLAYGROUND
- 4. PHASE 1B COMFORT STATION
- 5. INTERIM PIER DECK SITE PLAN & MATERIALS
- 6. SCHEDULE
- . APPENDIX: RESILIENCY & SUSTAINABILITY









Pier 42 Master Plan Programming (2013) Community Engagement Meeting 9 March 2020

East River Park

PROGRAM LEGEND

- 1 Knoll
- 2 Picnic Lawn
- 3 Bikeway
- 4 East River Esplanade
- **5** Seating Steps
- 6 Marsh
- 7 Overlook
- 8 Buffer
- 9 Nature Walk
- 10 Bridge
- Grove
- 2 River Promenade/Seating
- 13 Lawn
- Habitat Restoration
- 15 Playground
- Concession/ Comfort Station
- 17 Pier Pavillion
- 18 Multi-use Play Space
- 19 Fountain Plaza
- 20 Entrance Garden

Master Plan





Pier 42Neighborhood Activity UpdateCommunity Engagement Meeting9 March 2020

EAST RIVER PARK

EAST RIVER PARK AMPHITHEATER

EAST RIVER PARK COMPOST (LESEC)

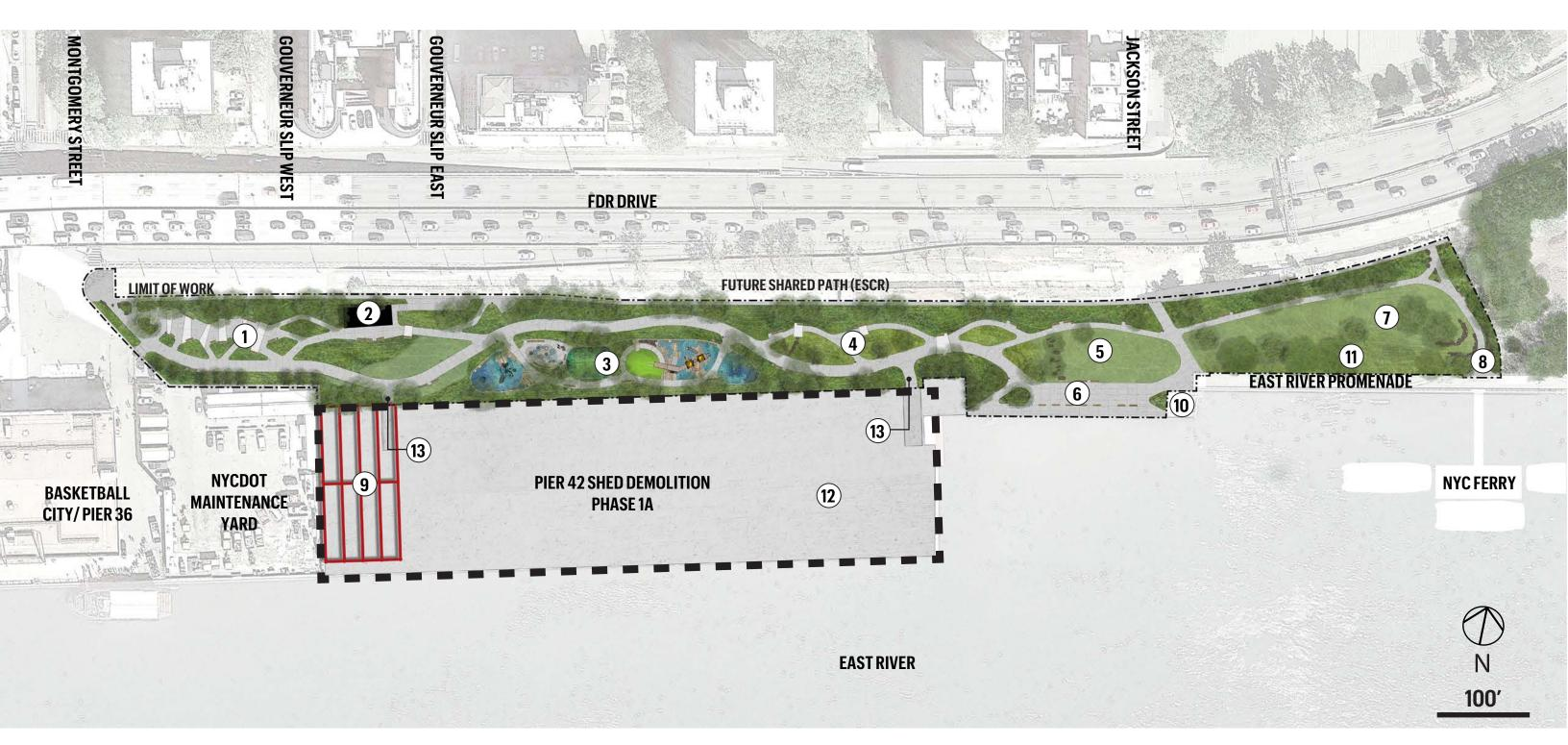
NYC FERRY - LOWER EAST SIDE CORLEARS HOOK STOP

CONED AIR VENT STRUCTURE

- 1. MASTER PLAN AND EXISTING CONDITIONS
- 2. PHASE 1B SITE PLAN AND MATERIALS
- 3. PHASE 1B PLAYGROUND
- 4. PHASE 1B COMFORT STATION
- 5. INTERIM PIER DECK SITE PLAN & MATERIALS
- 6. SCHEDULE
- . APPENDIX: RESILIENCY & SUSTAINABILITY







Key

- 1. ENTRY PLAZA
- **COMFORT STATION** 2.
- PLAYGROUND 3.
- LOWLAND GARDENS 4.
- 5. LAWN

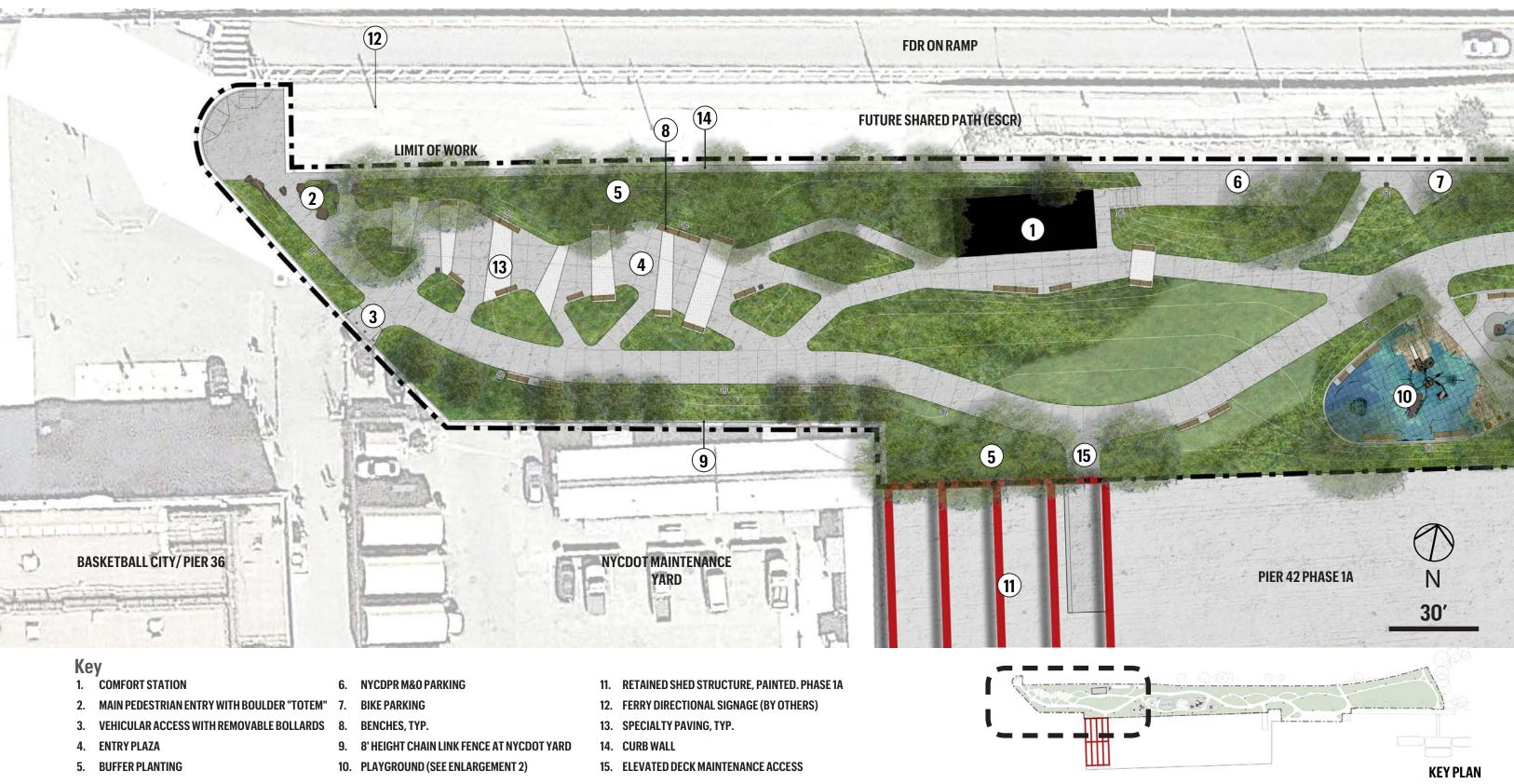
- **VIEWING PLAZA** 6.
- PICNIC KNOLL 7.
- FERRY LANDING WITH BOULDER TERRACE 8.
- 9. RETAINED SHED STRUCTURE FROM
- PHASE 1A

- 10. CON ED AIR VENT
- 11. EXISTING TREES TO REMAIN
- 12. ELEVATED DECK
 - 13. ELEVATED DECK MAINTENANCE ACCESS

















Pier 42Plan Enlargement: Entry PlazaCommunity Engagement Meeting9 March 2020

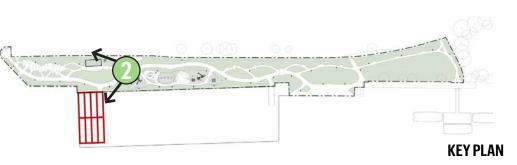






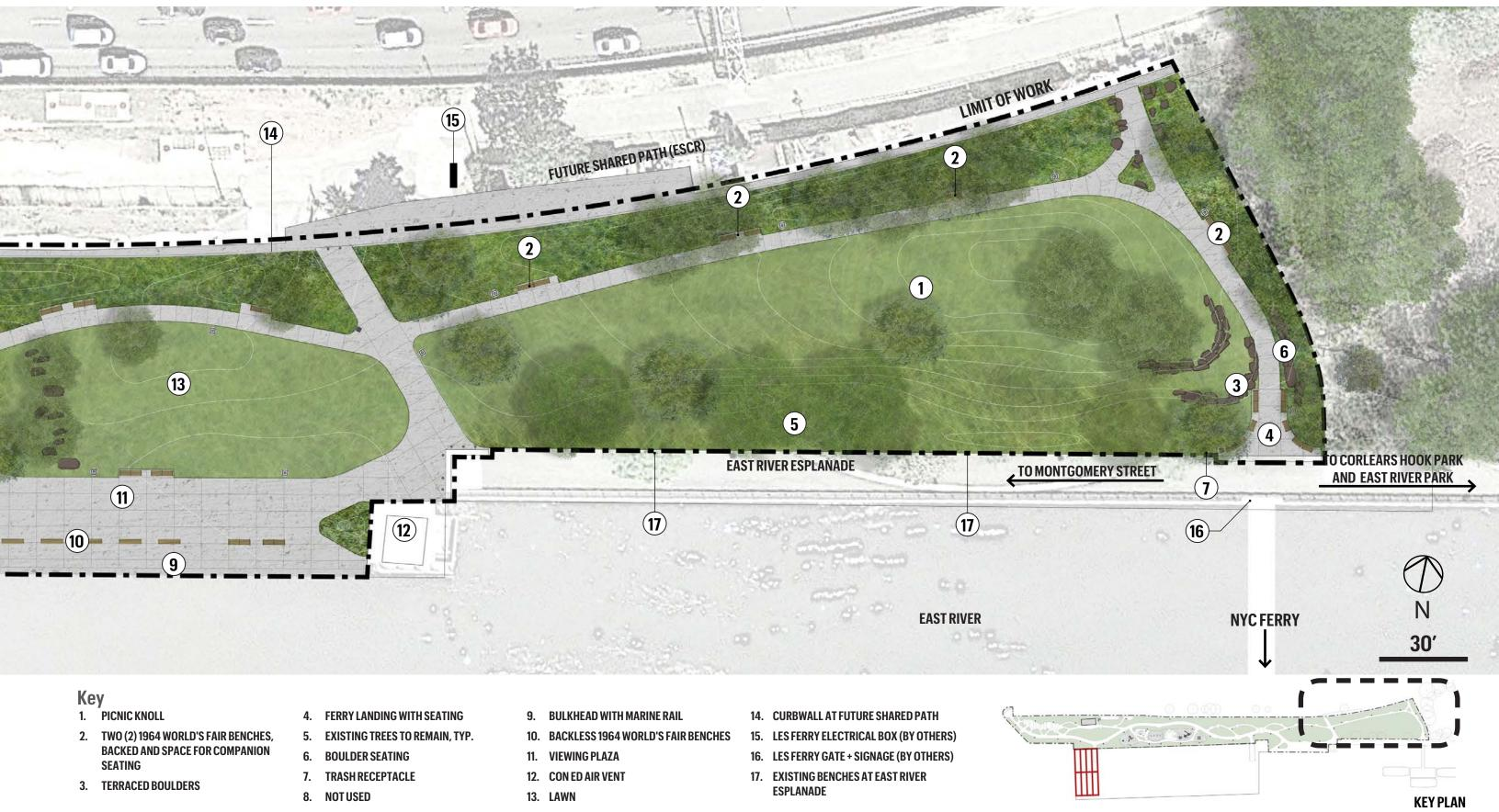
Pier 42 | Perspective 1: Park Entry Community Engagement Meeting | 9 March 2020

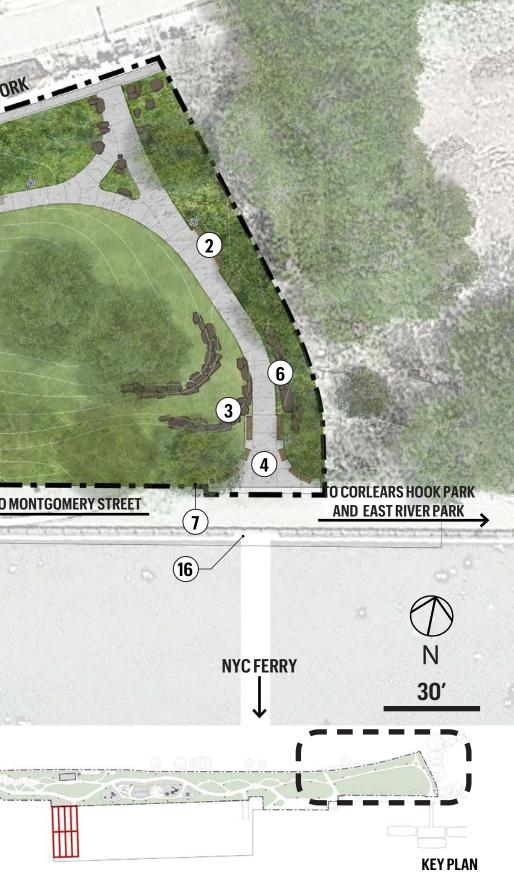






Pier 42Perspective 2: Comfort StationCommunity Engagement Meeting9 March 2020













Pier 42 Plan Enlargement: Ferry Landing Community Engagement Meeting 9 March 2020

13 of 38








Pier 42Perspective 3: View of Ferry Landing from Shared pathCommunity Engagement Meeting9 March 2020

14 of 38

BOULDERS





4 Natural cut boulders in lawn



5 Boulder Terrace

6 Small Boulder Scramble



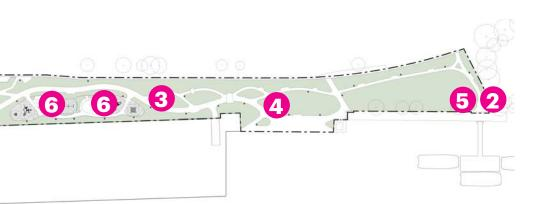


Pier 42Proposed Site MaterialsCommunity Engagement Meeting9 March 2020

• [/////] =



3 Stepping stones through planting area



SITE FURNISHINGS



BENCHES

1964 World's Fair Bench (Backed and Backless) Finish: Galvanized Recycled Plastic Lumber Color: Weathered Wood

TRASH RECEPTACLE

Big Belly Solar Receptacles

Sale of the second seco



NYC DOT City Rack Bicycle Rack

PAVING



Standard Concrete - Major Pathways and Plazas



Concrete with Exposed Aggregate - Plazas






Colored Concrete - Water Play



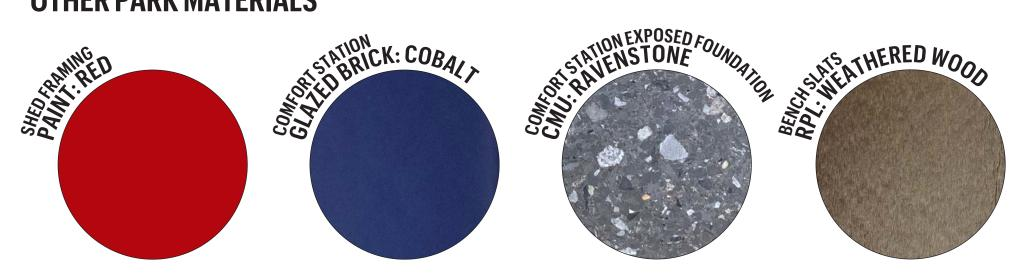


Pier 42Proposed Site MaterialsCommunity Engagement Meeting9 March 2020





OTHER PARK MATERIALS





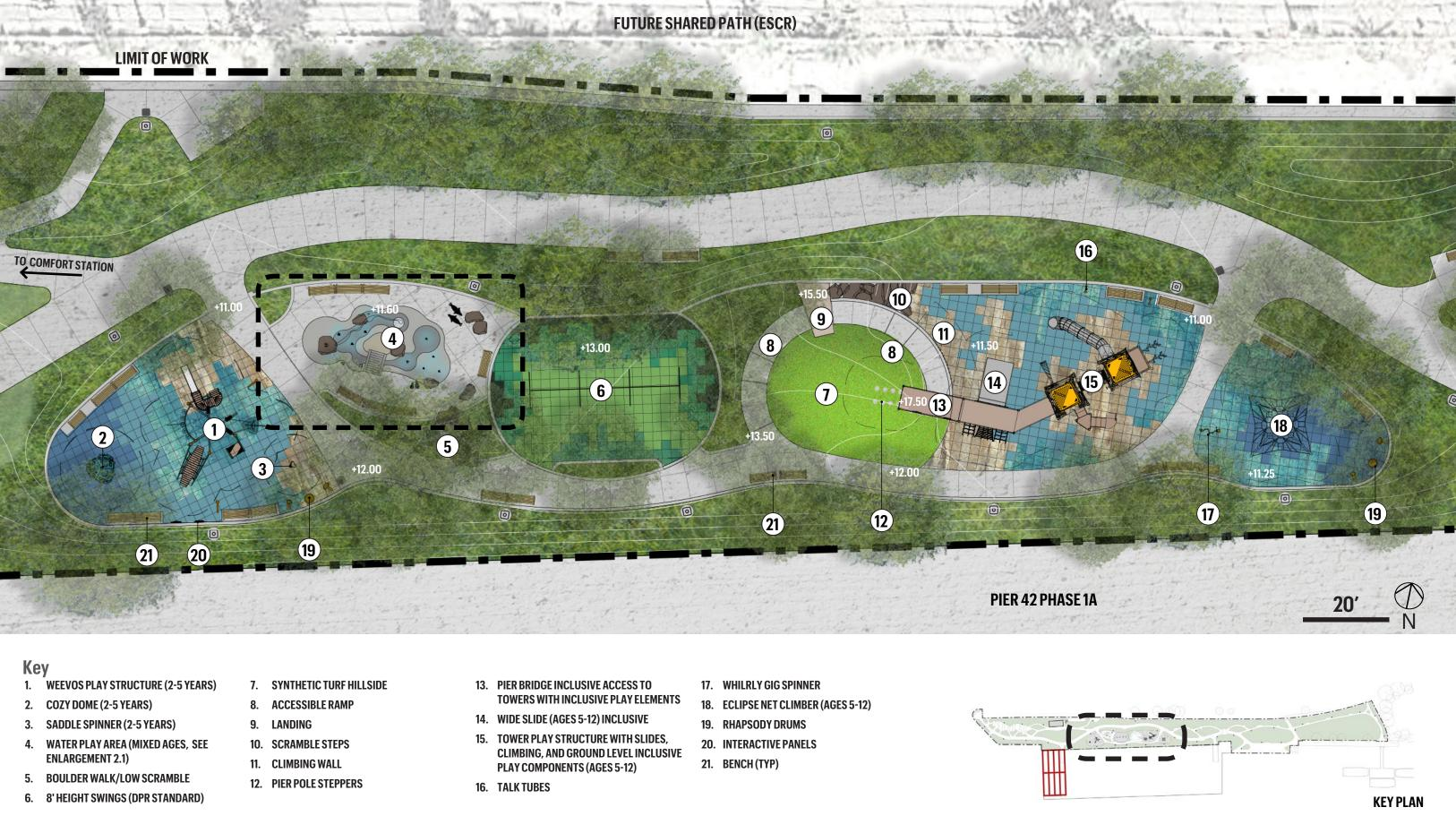
Pier 42 Proposed Site Materials Community Engagement Meeting 9 March 2020

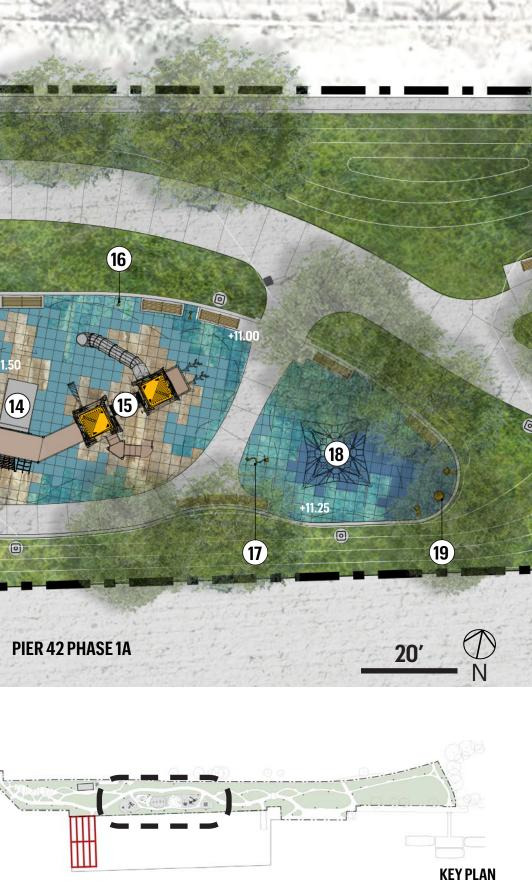
17 of 38

- 1. MASTER PLAN AND EXISTING CONDITIONS
- 2. PHASE 1B SITE PLAN AND MATERIALS
- 3. PHASE 1B PLAYGROUND
- 4. PHASE 1B COMFORT STATION
- 5. INTERIM PIER DECK SITE PLAN & MATERIALS
- 6. SCHEDULE
- . APPENDIX: RESILIENCY & SUSTAINABILITY









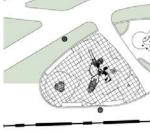






Pier 42Plan Enlargement: Playground Community Engagement Meeting 9 March 2020

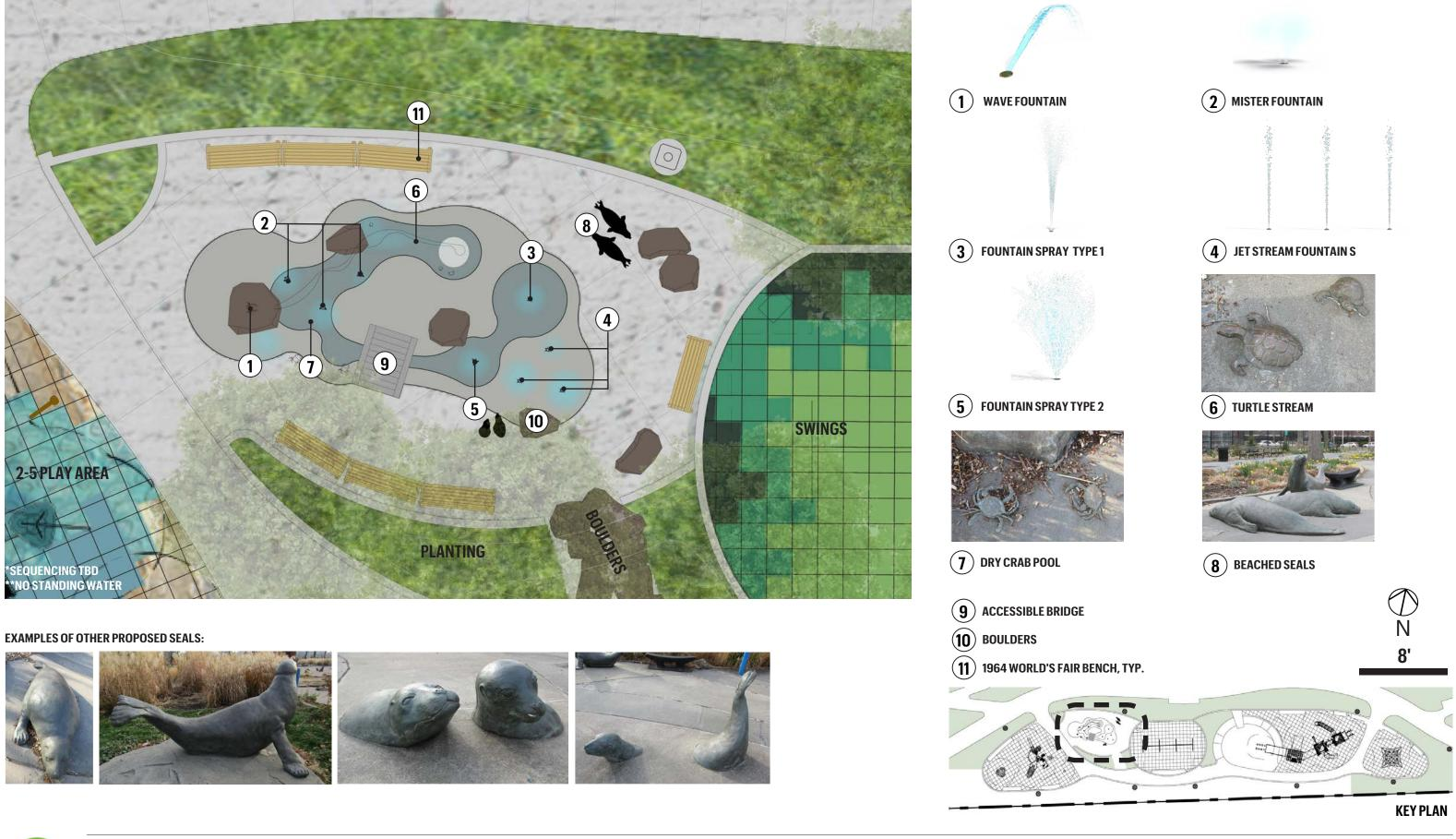






Pier 42 Perpsective 4: 5-12 Play Area Community Engagement Meeting 9 March 2020

KEY PLAN





Pier 42Plan Enlargement: Tidal Pool Water Play Community Engagement Meeting 9 March 2020







Pier 42Perspective 5: Water Play and 2-5 Playground AreasCommunity Engagement Meeting9 March 2020

22 of 38

- 1. MASTER PLAN AND EXISTING CONDITIONS
- 2. PHASE 1B SITE PLAN AND MATERIALS
- 3. PHASE 1B PLAYGROUND
- 4. PHASE 1B COMFORT STATION
- 5. INTERIM PIER DECK SITE PLAN & MATERIALS
- 6. SCHEDULE
- . APPENDIX: RESILIENCY & SUSTAINABILITY







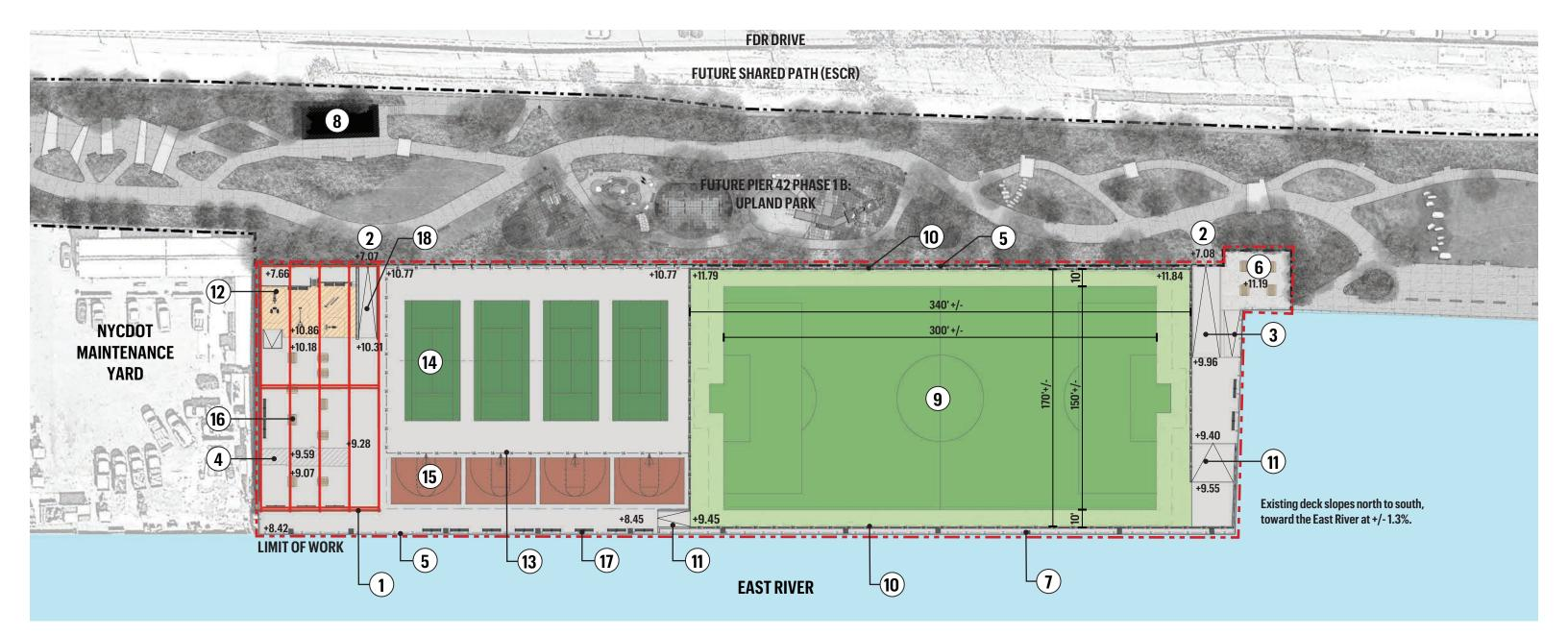


Pier 42Comfort Station PerspectiveCommunity Engagement Meeting9 March 2020

- 1. MASTER PLAN AND EXISTING CONDITIONS
- 2. PHASE 1B SITE PLAN AND MATERIALS
- 3. PHASE 1B PLAYGROUND
- 4. PHASE 1B COMFORT STATION
- 5. INTERIM PIER DECK SITE PLAN & MATERIALS
- 6. SCHEDULE
- . APPENDIX: RESILIENCY & SUSTAINABILITY







Key

- **EXISTING FRAME, PAINTED RED** 1.
- 2. **DECK ACCESS FROM PIER 42 PHASE 1B: UPLAND PARK**
- 3. **EXISTING RAMP**
- RAISED DECK, TYP. 4.
- **EXISTING 8' HEIGHT CHAIN LINK FENCE** 5.
- **ELEVATED DOCK** 6.
- 7. **EXISTING BOAT CLEATS, TYP.**
- **COMFORT STATION** 8.
- 9. SYNTHETIC TURF

- 10. RAISED CURB AT SOCCER FIELD WITH MODIFIED 16' HEIGHT FENCE
- 11. ACCESS TO SOCCER FIELD (MAX 5% SLOPE)
- 12. **OUTDOOR EXERCISE EQUIPMENT AREA**
- 13. **16' HEIGHT CHAIN LINK FENCE ON DECK**
- PAINTED TENNIS COURT, TYP OF 4. 14.
- PAINTED HALF COURT BASKETBALL, TYP OF 4. 15.
- PICNIC TABLE, TYP OF 13. **16**.
- 17. BENCH, TYP OF 17.
- 18. MODIFIED RAMP TO COMPLY WITH ADA REGULATIONS









Pier 42 Deck Site Plan Community Engagement Meeting 9 March 2020

DECK SURFACES



CONCRETE DECK COATING



OUTDOOR FITNESS SAFETY SURFACE



SYNTHETIC TURF

DECK FURNISHINGS



BENCHES 1964 World's Fair Bench (Backed) Finish: Galvanized Recycled Plastic Lumber: Weathered Wood



PICNIC TABLES Standard DPR picnic table Finish: Recycled Plastic Lumber: Weathered Wood



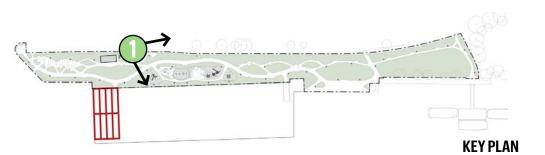
TRASH RECEPTACLES Big Belly Solar Receptacles







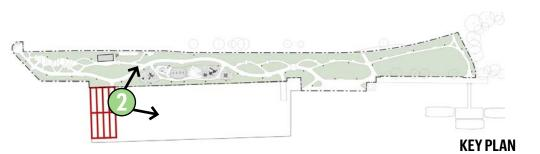






Pier 42 | Perpsective 1 Community Engagement Meeting | 9 March 2020








Pier 42 | Perpsective 2 Community Engagement Meeting | 9 March 2020



TRIPLE PARALLEL BARS




HAND CYCLER



CHEST/BACK PRESS



AB CRUNCH & LEG LIFT



STRETCH



ASSISTED ROW & PUSH-UP



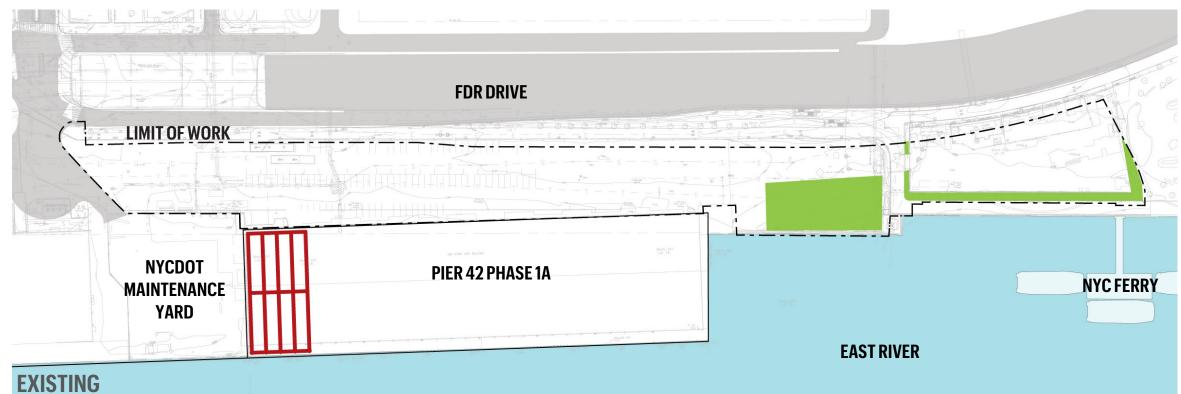


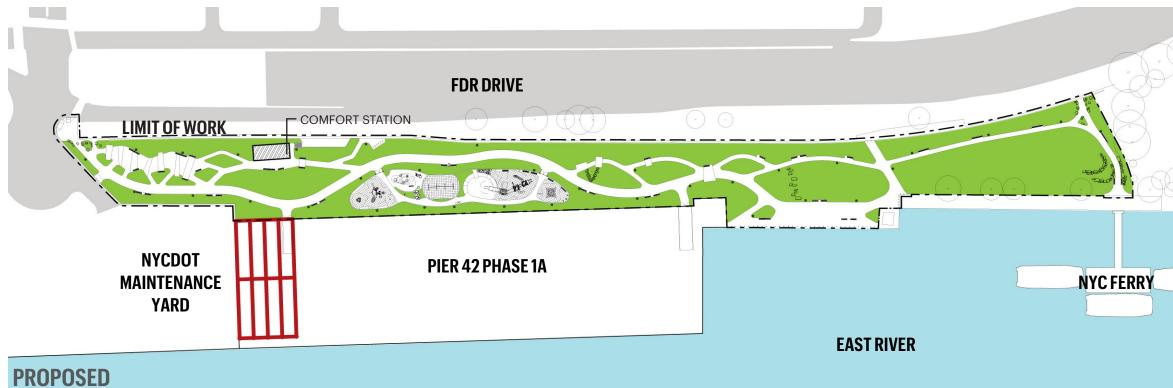




BALANCE STEPS









Pier 42Impervious ReductionCommunity Engagement Meeting9 March 2020



Ν

100'





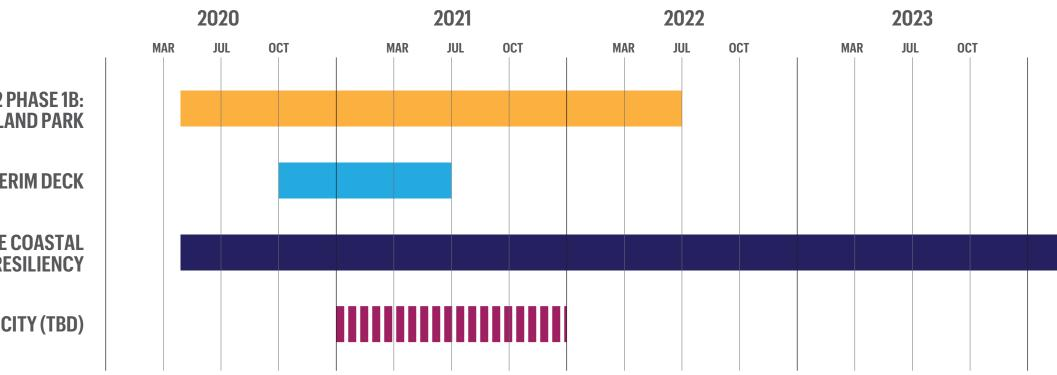


APPROX. REDUCTION	78,232 SF	52.82%
PROPOSED IMPERVIOUS	52,440 SF	35.40%
EXISTING IMPERVIOUS	130,672 SF	88.22%
	AREA	PERCENTAGE

- 1. MASTER PLAN AND EXISTING CONDITIONS
- 2. PHASE 1B SITE PLAN AND MATERIALS
- 3. PHASE 1B PLAYGROUND
- 4. PHASE 1B COMFORT STATION
- 5. INTERIM PIER DECK SITE PLAN & MATERIALS
- 6. SCHEDULE
- . APPENDIX: RESILIENCY & SUSTAINABILITY







PIER 42 PHASE 1B: **UPLAND PARK**

PIER 42:INTERIM DECK

EAST SIDE COASTAL RESILIENCY

BASKETBALL CITY (TBD)



Pier 42 DRAFT Schedule Community Engagement Meeting 9 March 2020

33 of 38

- 1. MASTER PLAN AND EXISTING CONDITIONS
- 2. PHASE 1B SITE PLAN AND MATERIALS
- 3. PHASE 1B PLAYGROUND
- 4. PHASE 1B COMFORT STATION
- 5. INTERIM PIER DECK SITE PLAN & MATERIALS
- 6. SCHEDULE
- 7. APPENDIX: RESILIENCY & SUSTAINABILITY





H

CORLEARS HOOK PARK

F.R.

MERY STREE

CHERRY STREET

WATER STREET

LIMIT OF WORK

500 YEAR FLOOD LEVEL 100 YEAR FLOOD LEVEL

SOUTH STREET

BASKETBALL CITY/ PIER 36

NYCDOT MAINTENACE YARD

EAST RIVER

.....

FDR DRIVE

PIER 42 PHASE 1B

PIER 42 PHASE 1A

Pier 42Existing Flood LevelsCommunity Engagement Meeting9 March 2020

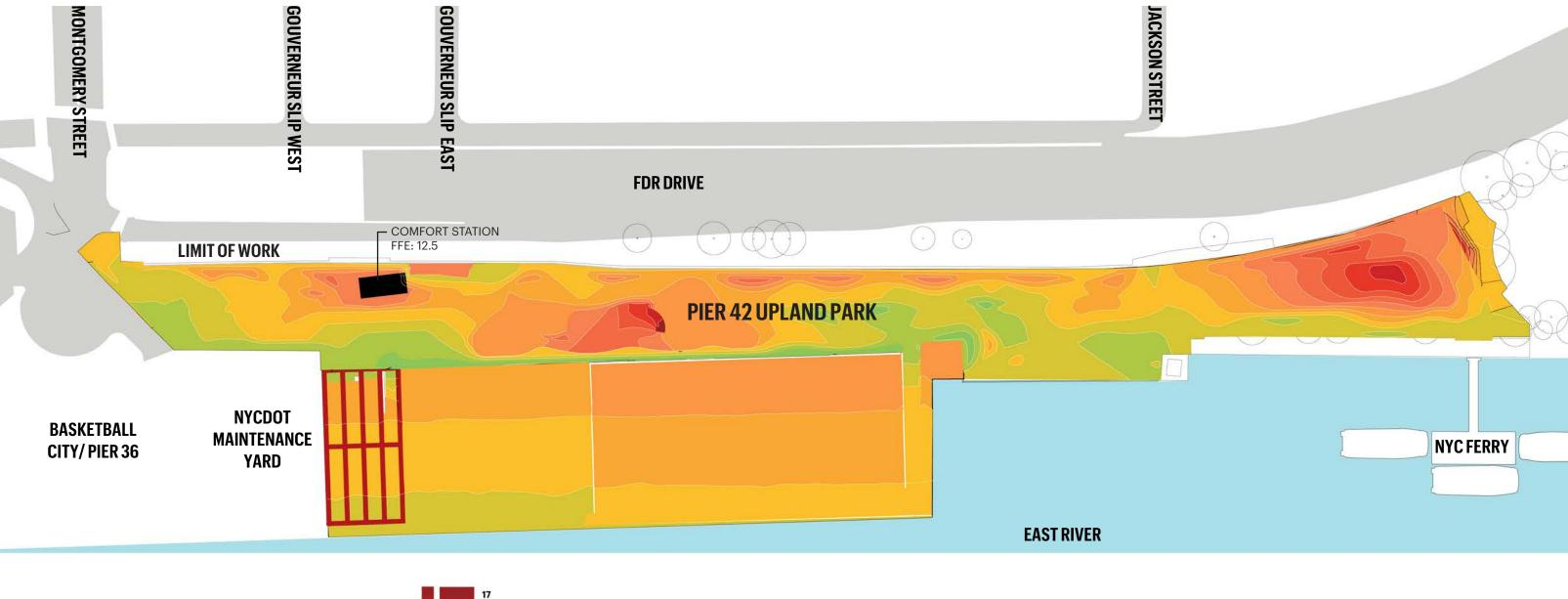


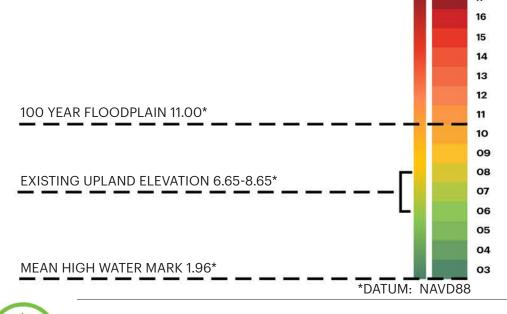
EAST RIVER PARK

EAST RIVER PARK

NYC FERRY - LOWER EAST SIDE CORLEARS HOOK STOP

CONED AIR VENT STRUCTURE





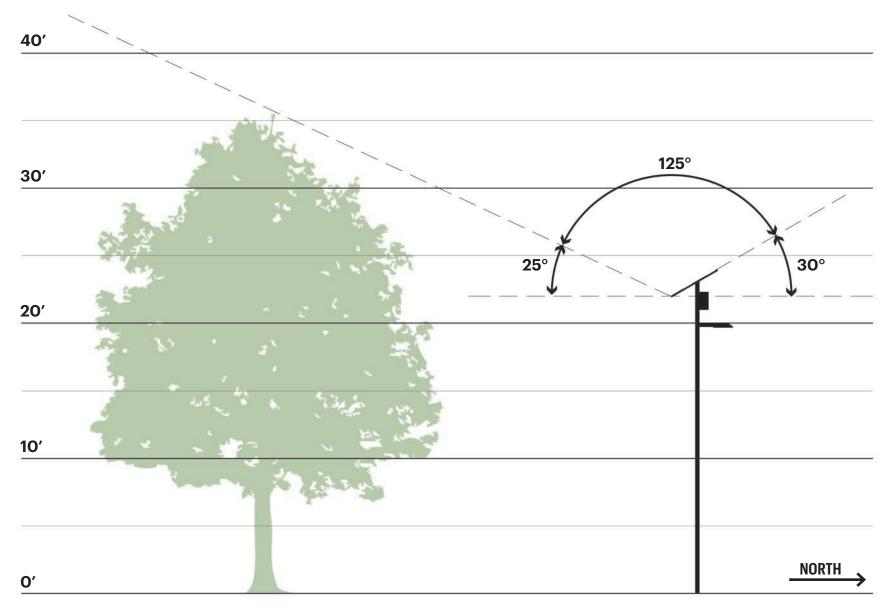
NYC Parks





36 of 38





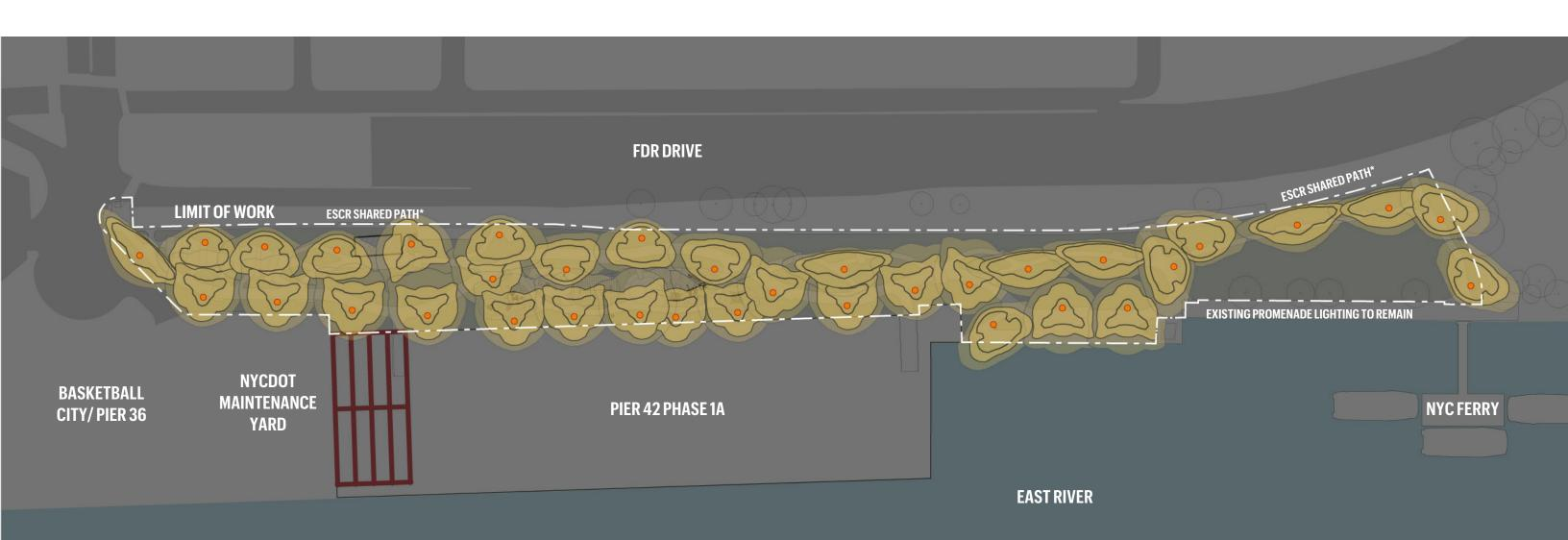
Proposed tree locations to be coordinated with solar light locations to not restrict light collection and output.

Evergen Solar LED Light by Sol.









Legend



Solar Light and Photometric Reach

*Lighting for shared path to be designed and installed under ESCR contract







38 of 38