# PIER 42 PHASE 1B: UPLAND PARK

Located along the East River, from Montgomery St to Jackson St, in the borough of Manhattan

COMMUNITY BOARD #3 PRESENTATION 11 JULY 2019 MNLA, NYCEDC, LMDC

Sini the addition in the


TTTTT

# CONTENTS

- 1. UPDATES TO PHASE 1B SITE PLAN & MATERIALS
- 2. UPDATES TO PHASE 1B PLAYGROUND
- 3. UPDATES TO COMFORT STATION
- 4. RESILIENCY & SUSTAINABILITY
- 5. COORDINATION & SCHEDULE
- 6. APPENDIX: MASTER PLAN OUTREACH PROCESS & ALTERNATES



Pier 42 Phase 1B: Upland Park Community Board #3 17 June 2019







Pier 42 Phase 1B: Upland ParkNeighborhood Activity UpdateCommunity Board #317 June 2019

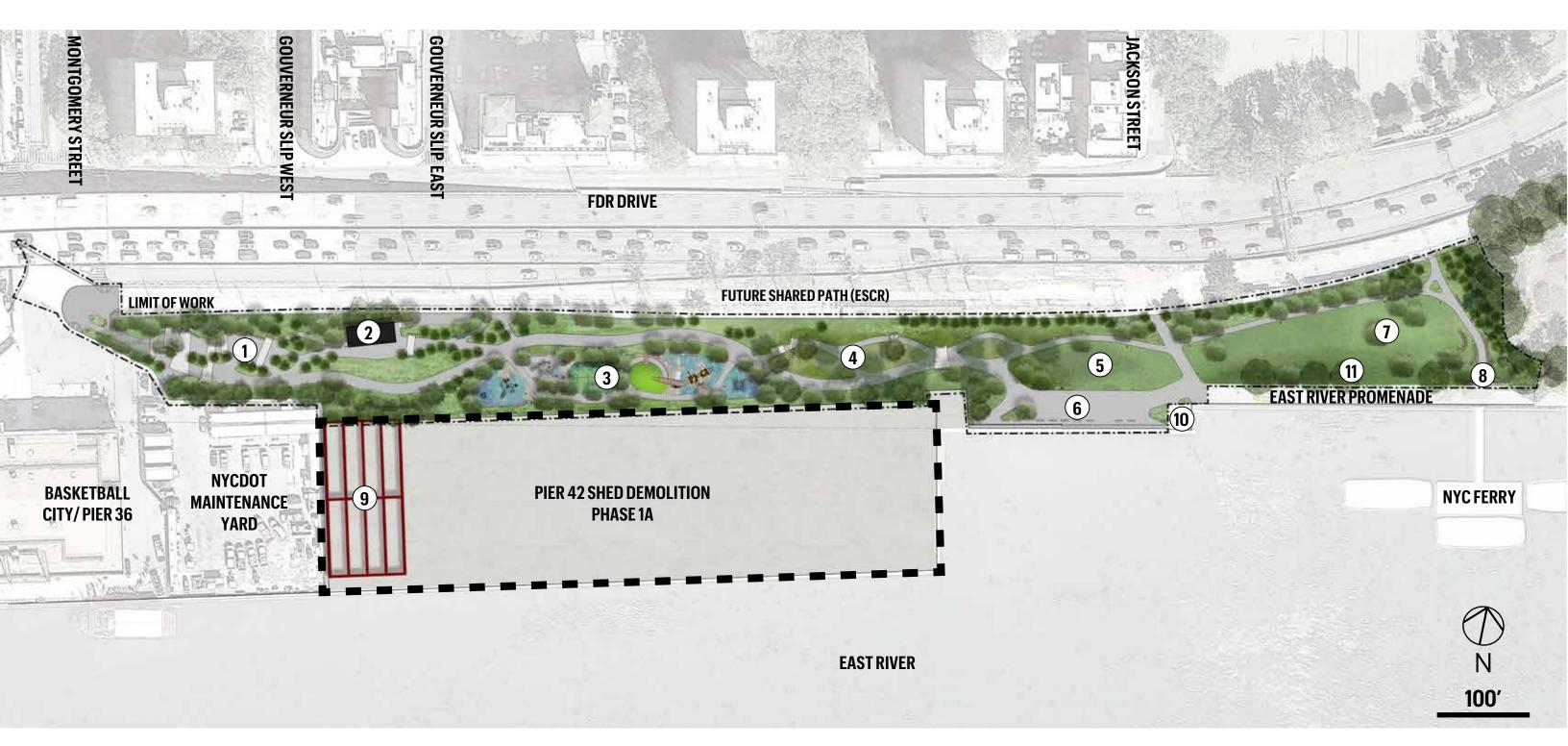
## **EAST RIVER PARK**

EAST RIVER PARK AMPHITHEATER

EAST RIVER PARK COMPOST (LESEC)

## NYC FERRY - LOWER EAST SIDE CORLEARS HOOK STOP

### **CONED AIR VENT STRUCTURE**



## Key

- 1. ENTRY PLAZA
- **COMFORT STATION** 2.
- PLAYGROUND 3.
- LOWLAND GARDENS 4.
- 5. LAWN

**VIEWING PLAZA** 6.

1A

- PICNIC KNOLL 7.
- FERRY LANDING WITH BOULDER TERRACE 8.
- 9. RETAINED SHED STRUCTURE FROM PHASE





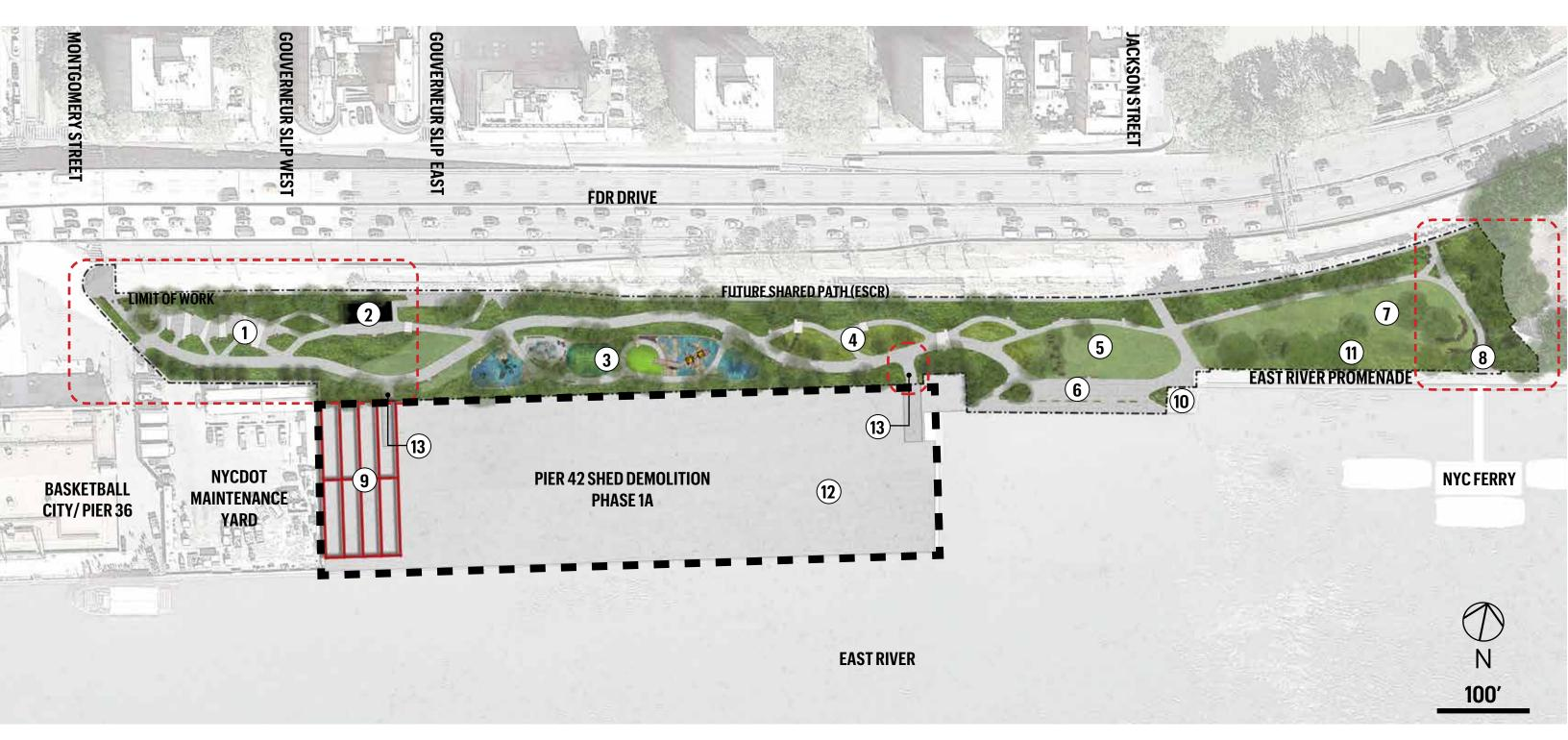




10. CON ED AIR VENT

11. EXISTING TREES TO REMAIN

Pier 42 Phase 1B: Upland ParkSite Plan Phase 1B (12 July 2018 CB#3 Meeting)Community Board #317 June 2019



## Key

- 1. ENTRY PLAZA
- **COMFORT STATION** 2.
- PLAYGROUND 3.
- LOWLAND GARDENS 4.
- 5. LAWN

- **VIEWING PLAZA** 6.
- PICNIC KNOLL 7.
- 8.
- PHASE 1A
- 10. CON ED AIR VENT
- 11. EXISTING TREES TO REMAIN
- FERRY LANDING WITH BOULDER TERRACE 12. ELEVATED DECK
- 9. RETAINED SHED STRUCTURE FROM
- 13. ELEVATED DECK MAINTENANCE ACCESS

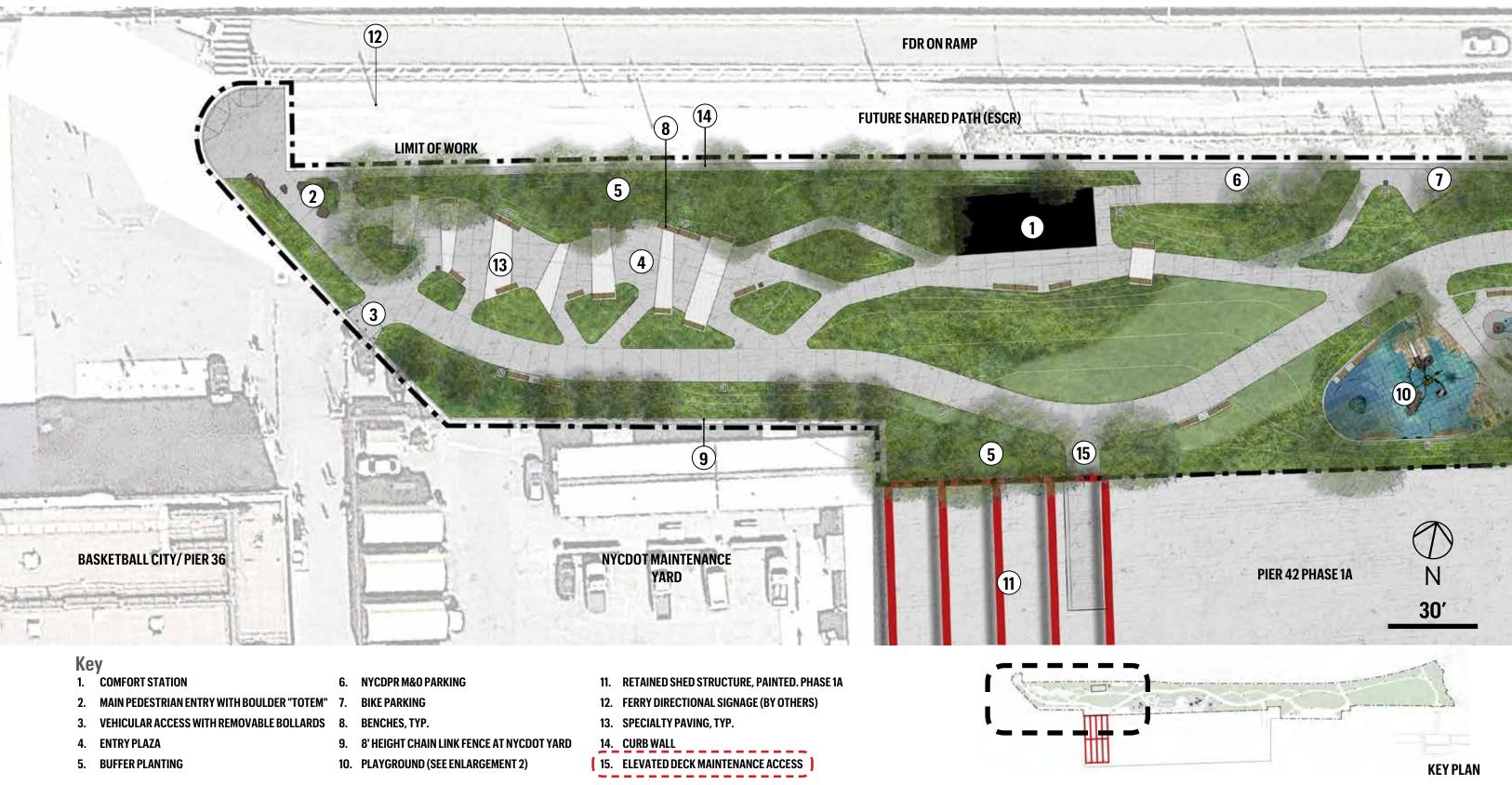








Pier 42 Phase 1B: Upland ParkSite Plan Phase 1BCommunity Board #317 June 2019



- Pier 42 Phase 1B: Upland ParkPlan Enlargement: Entry PlazaCommunity Board #317 June 2019



6 of 34

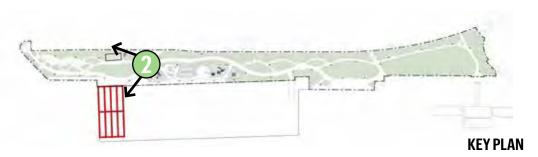






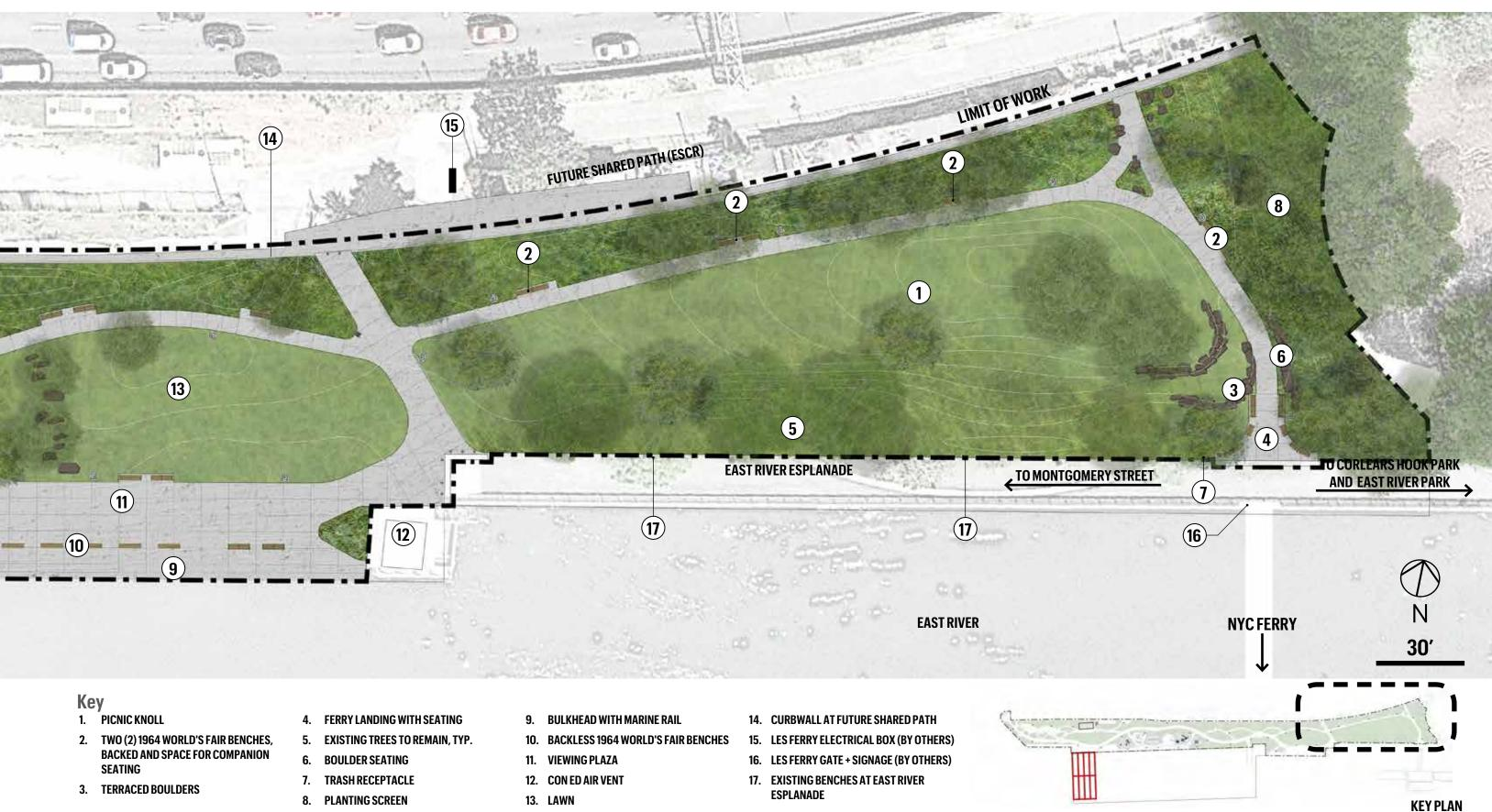
Pier 42 Phase 1B: Upland ParkPerspective 1: Park Entry<br/>17 June 2019







Pier 42 Phase 1B: Upland Park<br/>Community Board #3Perspective 2: Comfort Station<br/>17 June 2019













Pier 42 Phase 1B: Upland ParkPlan Enlargement: Ferry Landing<br/>Tommunity Board #3Community Board #317 June 2019








Pier 42 Phase 1B: Upland ParkPerspective 3: View of Ferry Landing from Shared path<br/>Community Board #317 June 2019

10 of 34

# **BOULDERS**







Large Entry 'Totem' 1



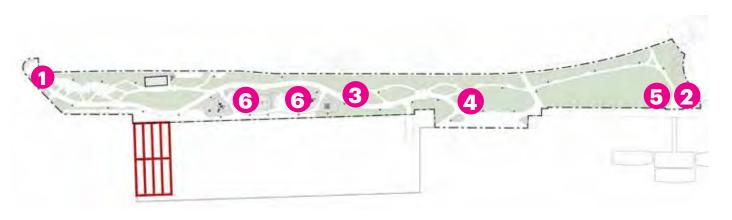
4 Natural cut boulders in lawn



**5** Boulder Terrace



6 Small Boulder Scramble







Pier 42 Phase 1B: Upland ParkProposed Site MaterialsCommunity Board #317 June 2019



3 Stepping stones through planting area

# **SITE FURNISHINGS**



BENCHES

**PATHWAY PAVING** 

1964 World's Fair Bench (Backed and Backless) Finish: Galvanized Recycled Plastic Lumber Color: Weathered Wood

# **TRASH RECEPTACLE**



**Big Belly Solar Receptacles** 




NYC DOT City Rack Bicycle Rack

# **PAVING**



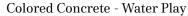
Standard Concrete - Major Pathways and Plazas



Concrete with Exposed Aggregate - Plazas



Hex Block - Esplanade Transition











Pier 42 Phase 1B: Upland ParkProposed Site MaterialsCommunity Board #317 June 2019





# **OTHER PARK MATERIALS**





Pier 42 Phase 1B: Upland ParkProposed Site MaterialsCommunity Board #317 June 2019

# CONTENTS

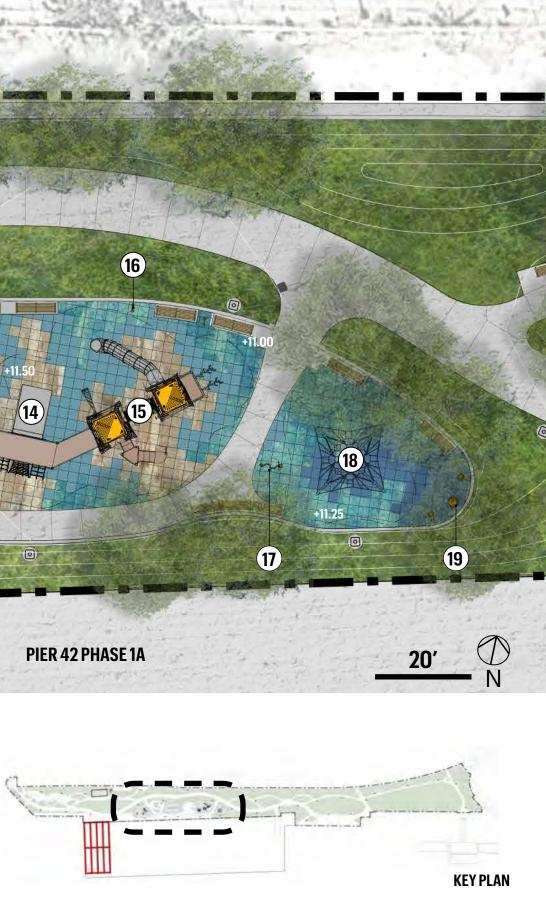
- 1. UPDATES TO PHASE 1B SITE PLAN & MATERIALS
- 2. UPDATES TO PHASE 1B PLAYGROUND
- 3. UPDATES TO COMFORT STATION
- 4. RESILIENCY & SUSTAINABILITY
- 5. COORDINATION & SCHEDULE
- 6. APPENDIX: MASTER PLAN OUTREACH PROCESS & ALTERNATES



Pier 42 Phase 1B: Upland Park Community Board #3 17 June 2019













Pier 42 Phase 1B: Upland ParkPlan Enlargement: Playground<br/>Community Board #317 June 2019





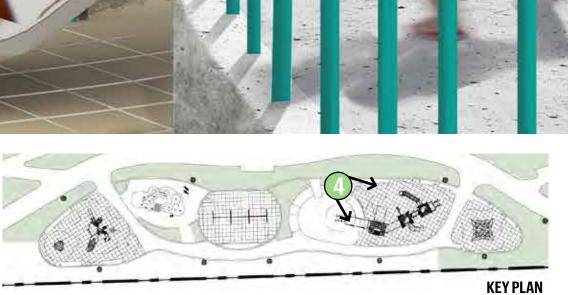
Pier 42 Phase 1B: Upland ParkPlay Structures Ages 5-12Community Board #317 June 2019





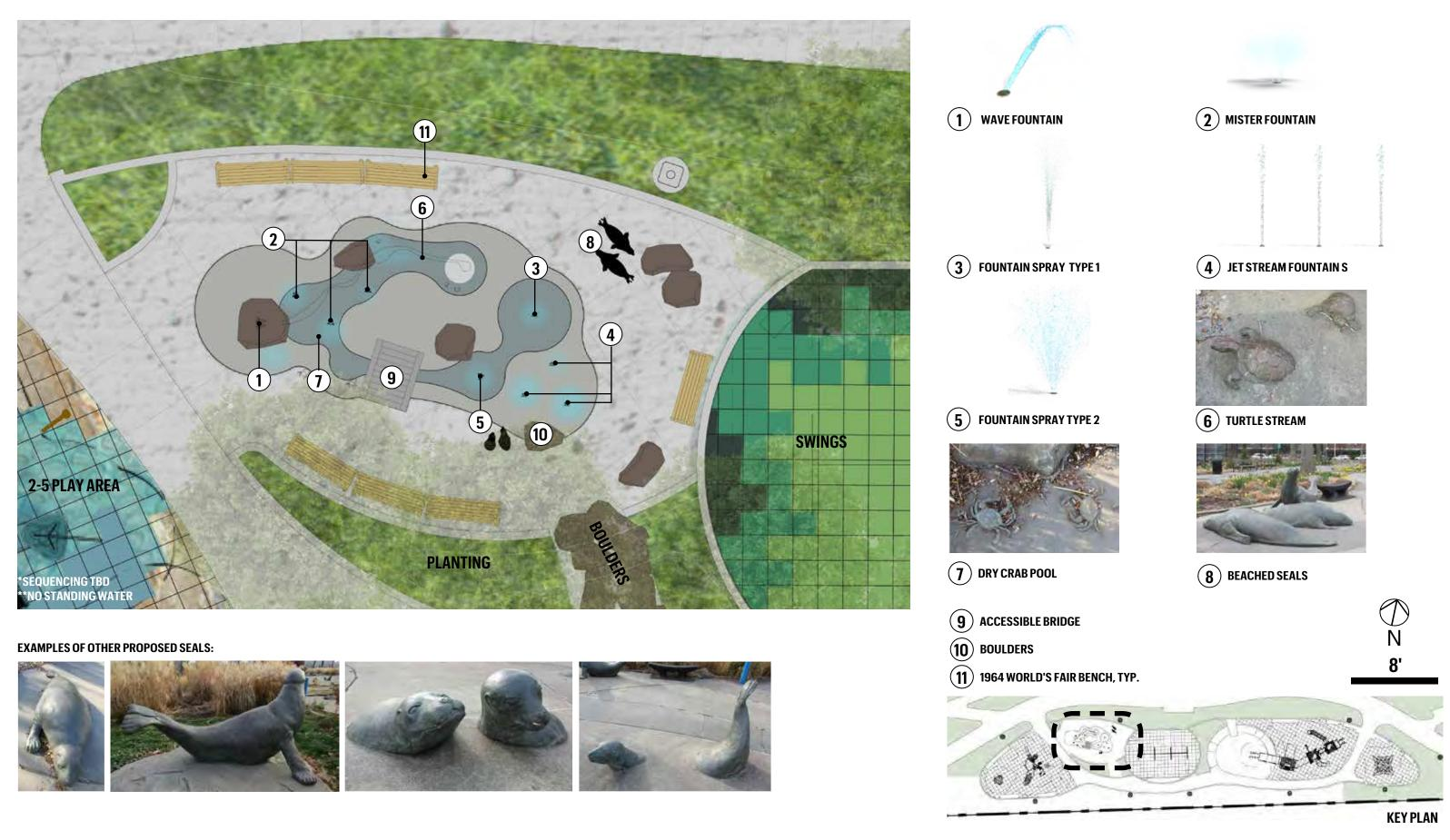
Pier 42 Phase 1B: Upland ParkPlay Structures Ages 5-12Community Board #317 June 2019







Pier 42 Phase 1B: Upland ParkPerpsective 4: 5-12 Play AreaCommunity Board #317 June 2019

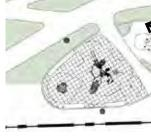




Pier 42 Phase 1B: Upland ParkPlan Enlargement: Tidal Pool Water Play<br/>Community Board #317 June 2019

19 of 34







Pier 42 Phase 1B: Upland ParkPerspective 5: Water Play and 2-5 Playground AreasCommunity Board #317 June 2019

20 of 34


**KEY PLAN** 

# CONTENTS

- 1. UPDATES TO PHASE 1B SITE PLAN & MATERIALS
- 2. UPDATES TO PHASE 1B PLAYGROUND
- 3. UPDATES TO COMFORT STATION
- 4. RESILIENCY & SUSTAINABILITY
- 5. COORDINATION & SCHEDULE
- 6. APPENDIX: MASTER PLAN OUTREACH PROCESS & ALTERNATES



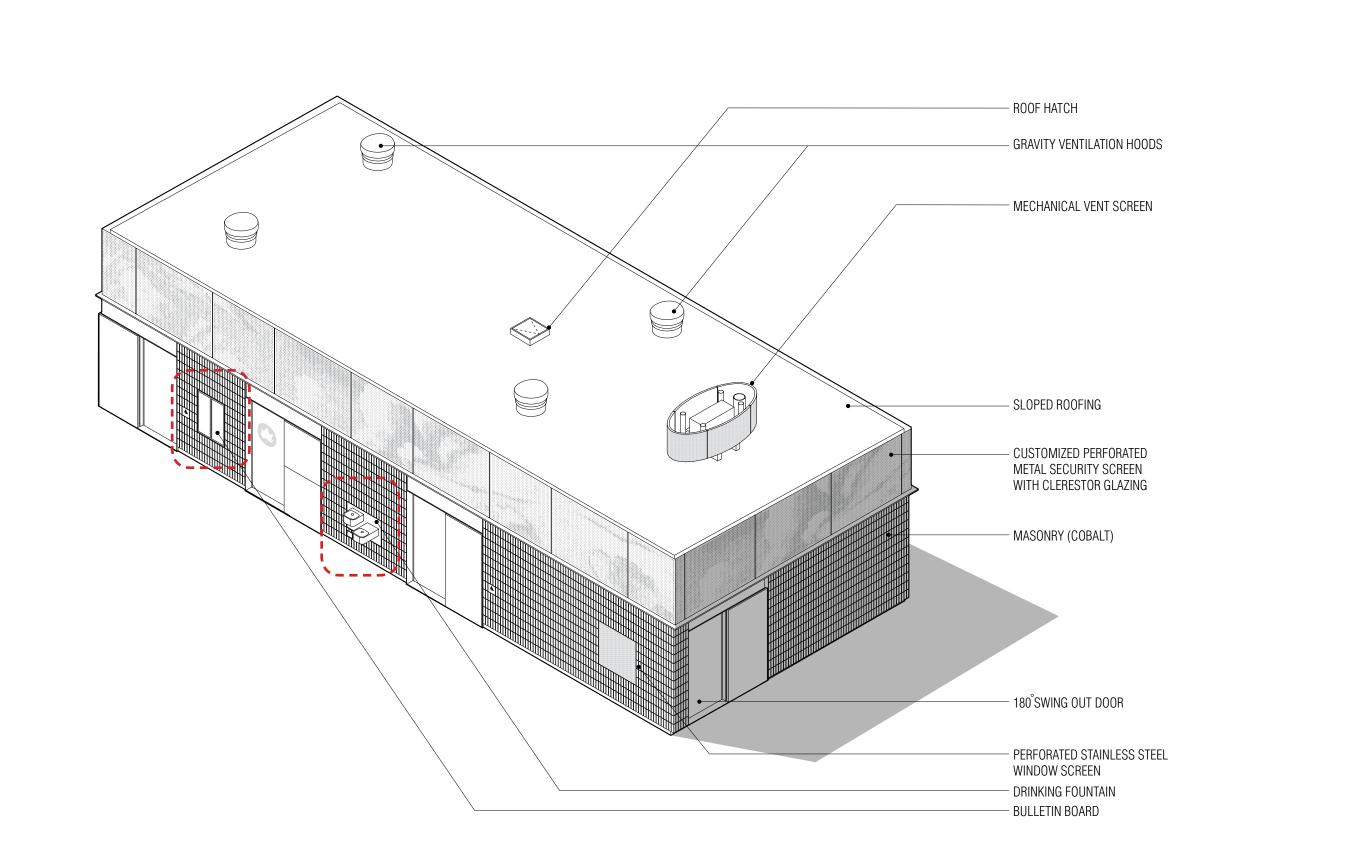
Pier 42 Phase 1B: Upland Park Community Board #3 17 June 2019







Pier 42 Phase 1B: Upland ParkComfort Station Perspective<br/>17 June 2019






Pier 42 Phase 1B: Upland ParkComfort Station Axon<br/>17 June 2019

# CONTENTS

- 1. UPDATES TO PHASE 1B SITE PLAN & MATERIALS
- 2. UPDATES TO PHASE 1B PLAYGROUND
- 3. UPDATES TO COMFORT STATION
- 4. RESILIENCY & SUSTAINABILITY
- 5. COORDINATION & SCHEDULE
- 6. APPENDIX: MASTER PLAN OUTREACH PROCESS & ALTERNATES



Pier 42 Phase 1B: Upland Park Community Board #3 17 June 2019



# Н

**CORLEARS HOOK** PARK

R

**MERY STREE** 

CHERRY STREET

WATER STREET

LIMIT OF WORK

**500 YEAR FLOOD LEVEL 100 YEAR FLOOD LEVEL** 

SOUTH STREET

BASKETBALL CITY/ PIER 36

NYCDOT MAINTENACE YARD

**EAST RIVER** 

x

FDR DRIVE

**PIER 42 PHASE 1B** 

**PIER 42 PHASE 1A** 

Pier 42 Phase 1B: Upland ParkExisting Flood LevelsCommunity Board #317 June 2019



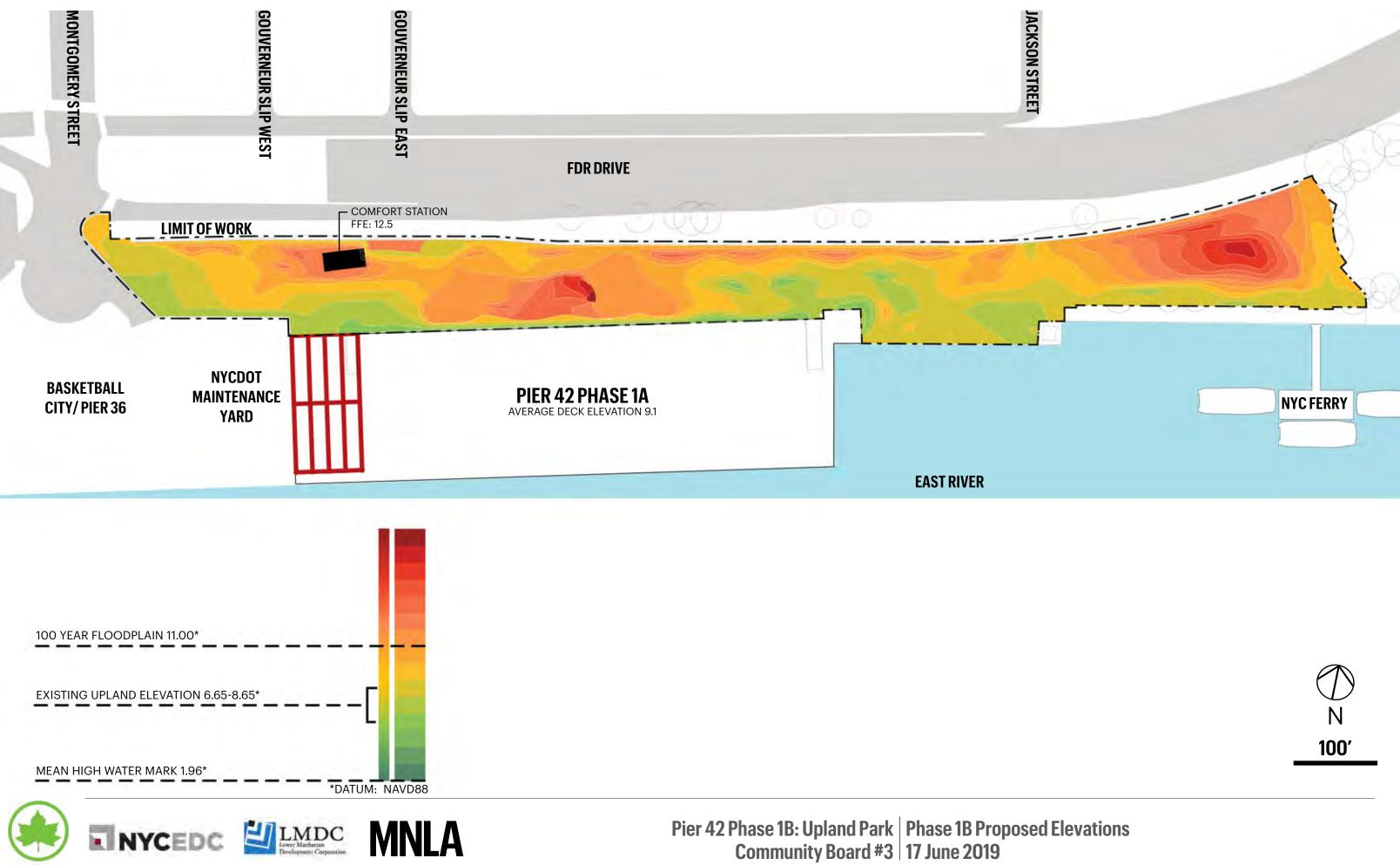
### **EAST RIVER PARK**

# EAST RIVER PARK AMPHITHEATER

### **NYC FERRY - LOWER EAST SIDE CORLEARS HOOK STOP**

### **CONED AIR VENT STRUCTURE**

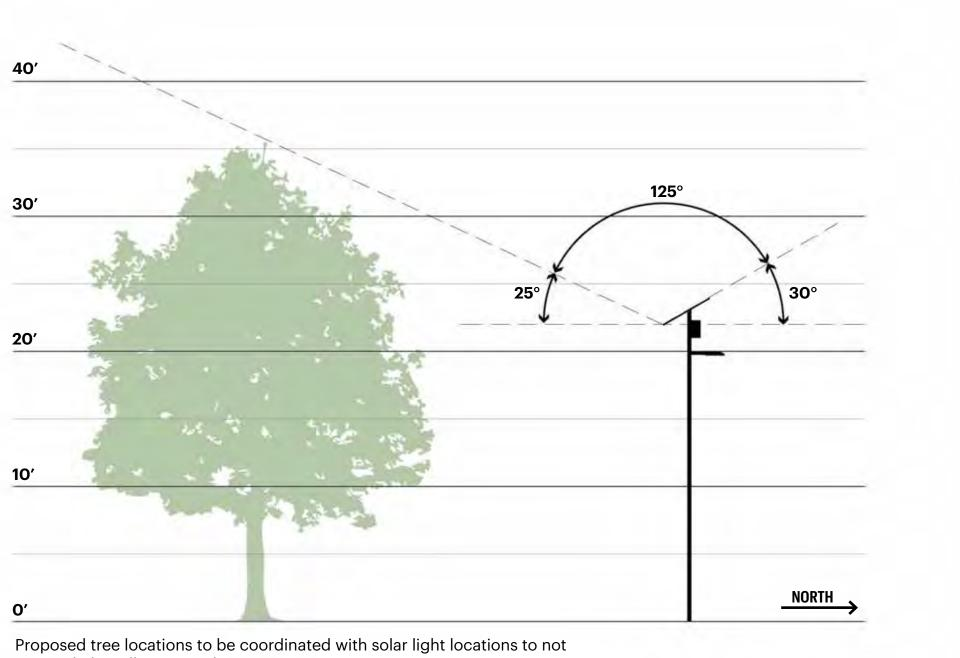
1000



NYC Parks

26 of 34





restrict light collection and output.

Evergen Solar LED Light by Sol.









# Legend



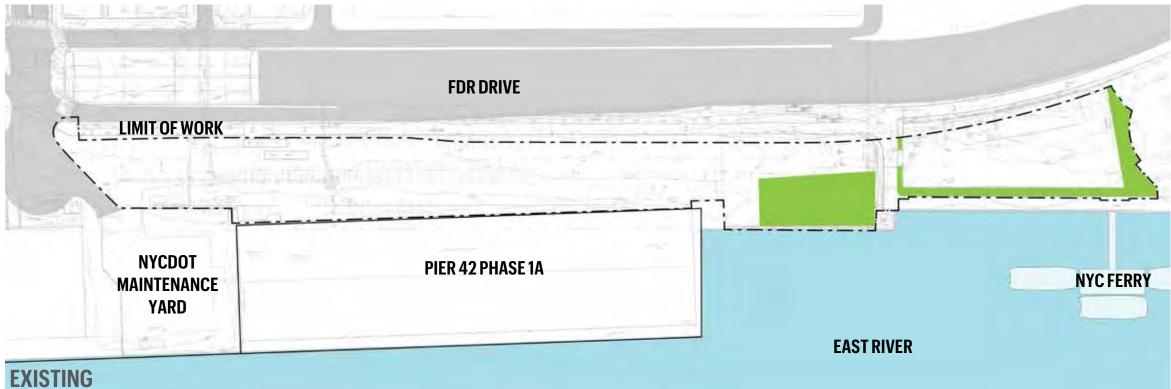
Solar Light and Photometric Reach

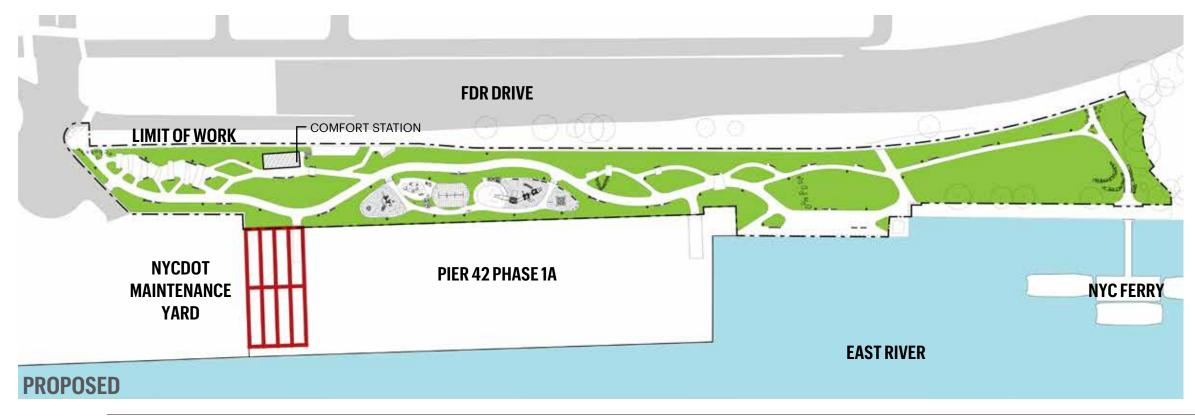
\*Lighting for shared path to be designed and installed under ESCR contract



Pier 42 Phase 1B: Upland ParkSolar Lighting PlanCommunity Board #317 June 2019







# NYC Parks

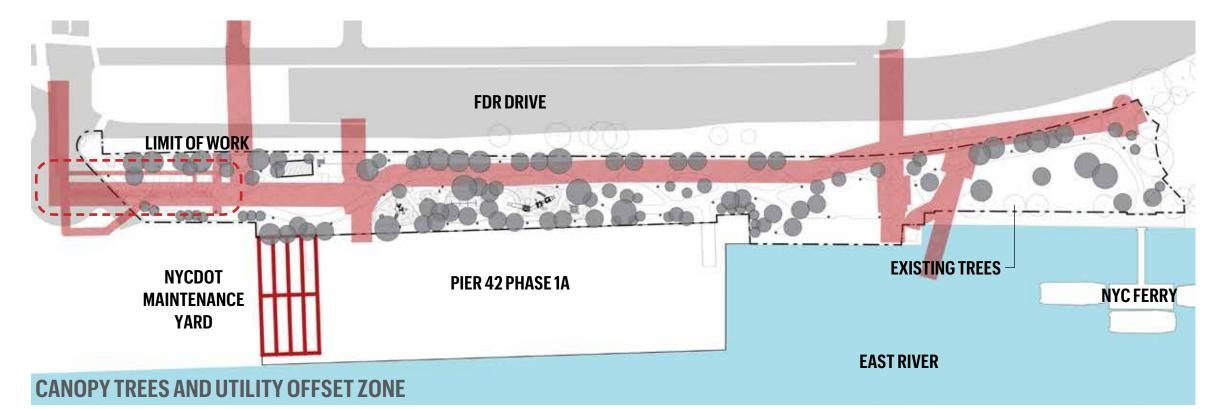
Pier 42 Phase 1B: Upland ParkImpervious ReductionCommunity Board #317 June 2019

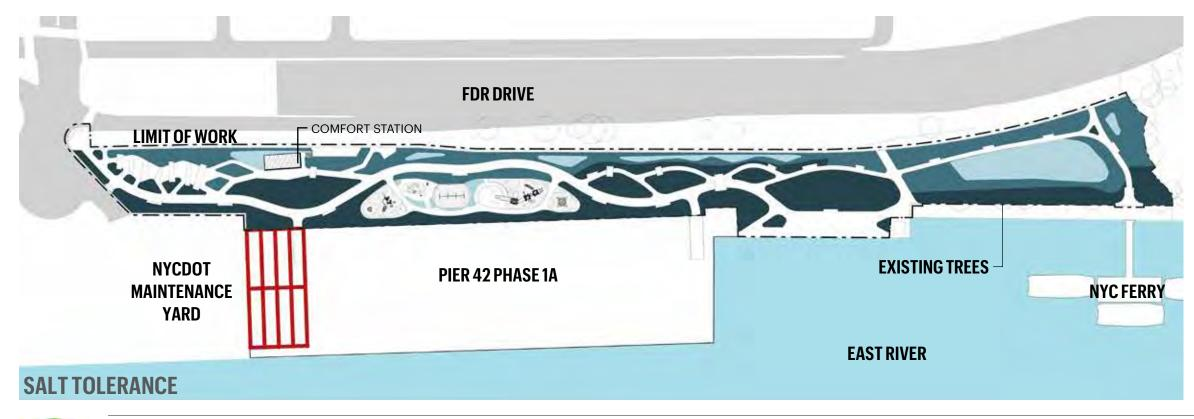






<b>APPROX. REDUCTION</b>	78,232 SF	<b>52.82</b> %
PROPOSED IMPERVIOUS	52,440 SF	35.40%
EXISTING IMPERVIOUS	130,672 SF	88.22%
	AREA	PERCENTAGE





NYC Parks

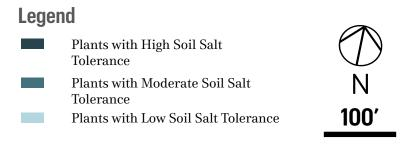
Pier 42 Phase 1B: Upland ParkPlanting ConsiderationsCommunity Board #317 June 2019

# Legend



Proposed Canopy Tree

Offset Zone for Existing Utility - No Tree Planting




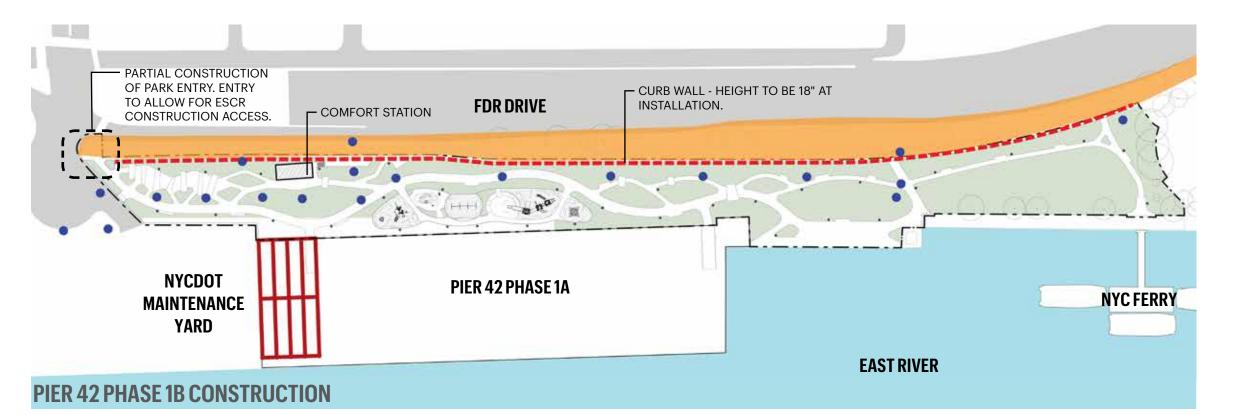
# CONTENTS

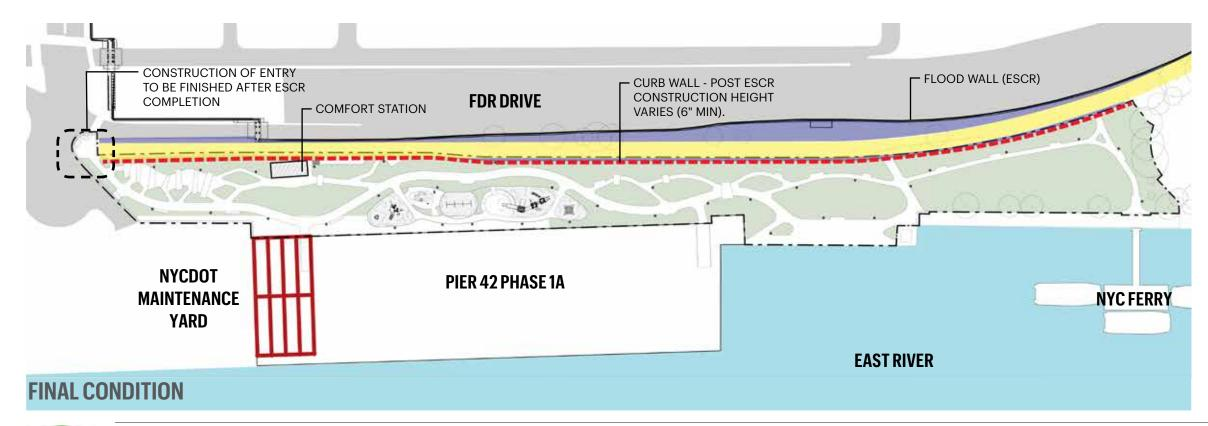
- 1. UPDATES TO PHASE 1B SITE PLAN & MATERIALS
- 2. UPDATES TO PHASE 1B PLAYGROUND
- 3. UPDATES TO COMFORT STATION
- 4. RESILIENCY & SUSTAINABILITY
- 5. COORDINATION & SCHEDULE
- 6. APPENDIX: MASTER PLAN OUTREACH PROCESS & ALTERNATES



Pier 42 Phase 1B: Upland Park Community Board #3 17 June 2019









Pier 42 Phase 1B: Upland ParkESCR CoordinationCommunity Board #317 June 2019

# Legend

**————** Curb Wall (Pier 42 Phase 1B)

ESCR Construction Zone/Access Route

ESCR Manhole and Regulator Floodproofing (Work to occur during Pier 42 Construction)

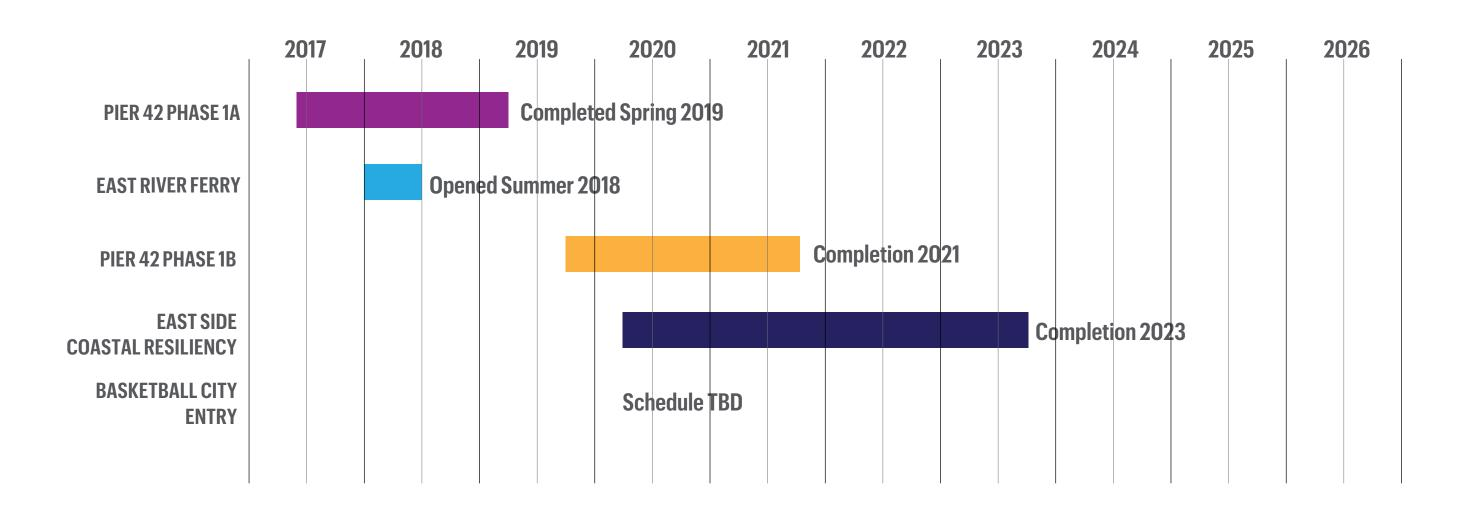
### Legend

**————** Curb Wall (Pier 42 Phase 1B)

ESCR Shared Path

ESCR Edge (Treatment Varies)







# CONTENTS

- 1. UPDATES TO PHASE 1B SITE PLAN & MATERIALS
- 2. UPDATES TO PHASE 1B PLAYGROUND
- 3. UPDATES TO COMFORT STATION
- 4. RESILIENCY & SUSTAINABILITY
- 5. COORDINATION & SCHEDULE
- 6. APPENDIX: MASTER PLAN OUTREACH PROCESS & ALTERNATES



Pier 42 Phase 1B: Upland Park Community Board #3 17 June 2019



# **STAKEHOLDER ENGAGEMENT PROCESS**

CB3 Meeting #1 ······	Ju
Pier 42 Walking tour w/ community ······	Se
CB3 Meeting #2: LISTENING PROGRAMMING ······	Oc
CAAAV Meeting ······	De
CB3 Meeting #3: LISTENING PROGRAMMING ······	Jar
Seward Park Coop ······	Jar
Local High Schools ······	Jar
NYCHA Houses: LaGuardia, Vladeck, Baruch and Rutgers	Fe
Lower East Side Ecology Center ······	Fe
Blueway Plan, WXY architecture + urban design	Fe
PS 134	Fe
CB3 Meeting #4: MASTER PLAN CONCEPTS ······	Ma
CB3 Meeting #5: THE MASTER PLAN ······	De
PDC Conceptual Meeting	Jar

ne 27, 2012 ptember 30, 2012 tober 4, 2012 cember 16, 2012 nuary 23, 2013 nuary 28, 2013 nuary 31, 2013 bruary 5, 2013 bruary 5, 2013 bruary 15, 2013 bruary 27, 2013 ay 9, 2013 cember 5, 2013 nuary 6, 2014





NYC Department of Parks and Recreation Mathews Nielsen Landscape Architects

Pier 42 and Adjacent Landscape 12/5/2013



**East River Park** 

### **PROGRAM LEGEND**

- 1 Knoll
- 2 Picnic Lawn
- Bikeway 3
- East River Esplanade 4
- Seating Steps 6
- Marsh 6
- Overlook 7
- Buffer 8
- 9 Nature Walk
- 10 Bridge
- **1** Grove
- 2 River Promenade/Seating
- 13 Lawn
- Habitat Restoration
- 15 Playground
- **16** Concession/ Comfort
  - Station
- Pier Pavillion
- 18 Artificial Turf
- **19** Fountain Plaza
- 20 Entrance Garden

# **Enhanced Partial Deck Concept** No Kayak Basin 46





NYC Department of Parks and Recreation Mathews Nielsen Landscape Architects

Pier 42 and Adjacent Landscape 12/5/2013

**East River Park** 

### **PROGRAM LEGEND**

- 1 Knoll
- 2 Picnic Lawn
- Bikeway 3
- East River Esplanade 4
- Seating Steps 5
- Marsh 6
- Overlook 7
- Buffer 8
- 9 Nature Walk
- 10 Bridge
- **1** Grove
- 2 River Promenade/Seating
- 13 Lawn
- Habitat Restoration
- 15 Playground
- **16** Concession/ Comfort
  - Station
- Pier Pavillion
- 18 Kayak Launch
- 19 Fountain Plaza
- 20 Entrance Garden

# **Enhanced Partial Deck Concept** with Kayak Basin 47