

BK Bridge - Montgomery Coastal Resilience

December 16, 2019 Design Progress for Two Bridges Neighborhood Project Knickerbocker Village







Agenda

1 Lower Manhattan Coastal Resiliency

Project Recap

3 Design Updates














Flood Risk



Storm Surge



Sea Level Rise (SLR)



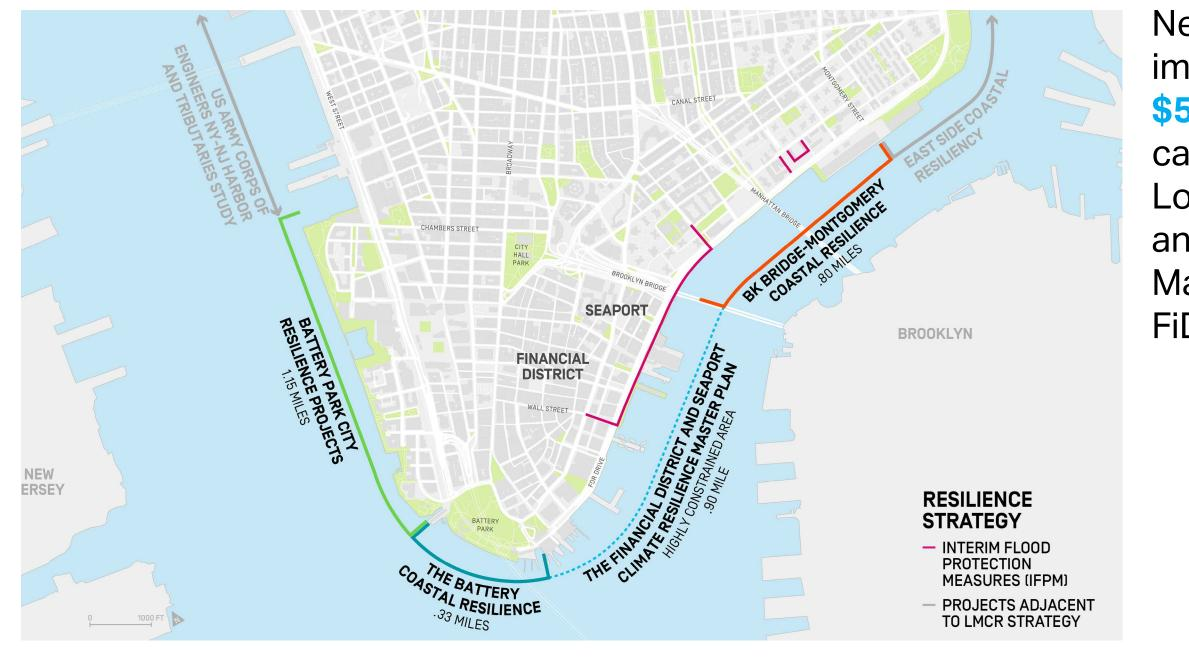














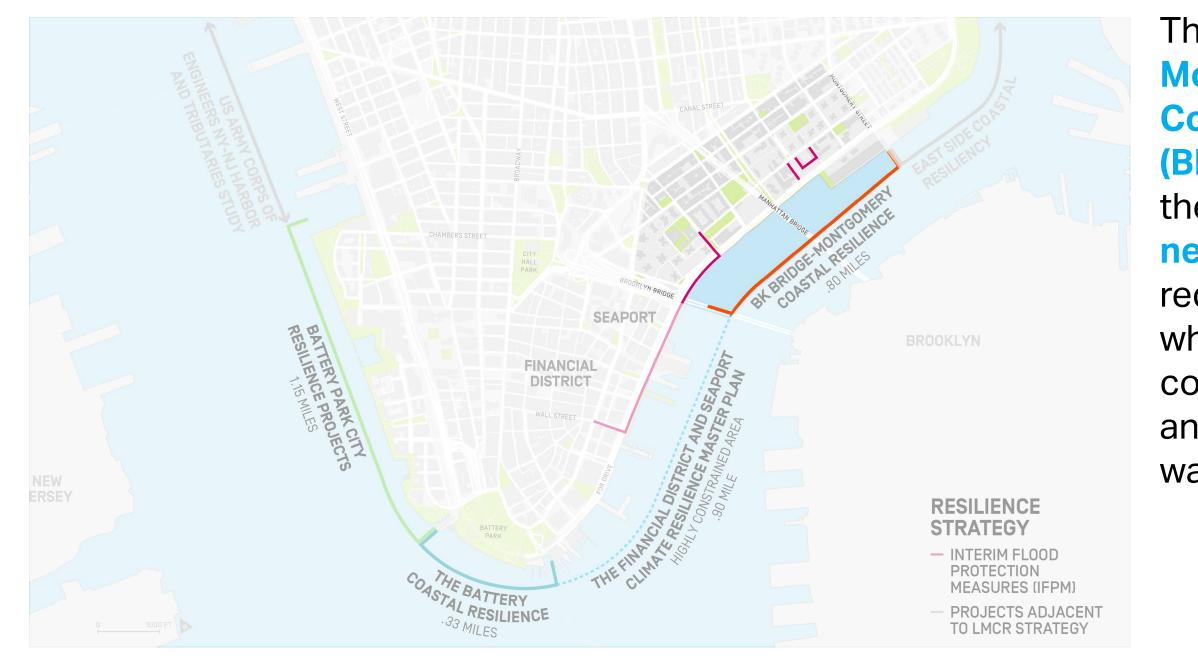




BK Bridge - Montgomery Coastal Resilience

New York City is implementing \$500M in on-land capital projects in Lower Manhattan and advancing a Master Plan for FiDi-Seaport














The **BK Bridge-Montgomery Coastal Resilience** (BMCR) project in the Two Bridges neighborhood will reduce flooding while maintaining the community's views and access to the waterfront.



Flood damage in Two Bridges from Hurricane Sandy







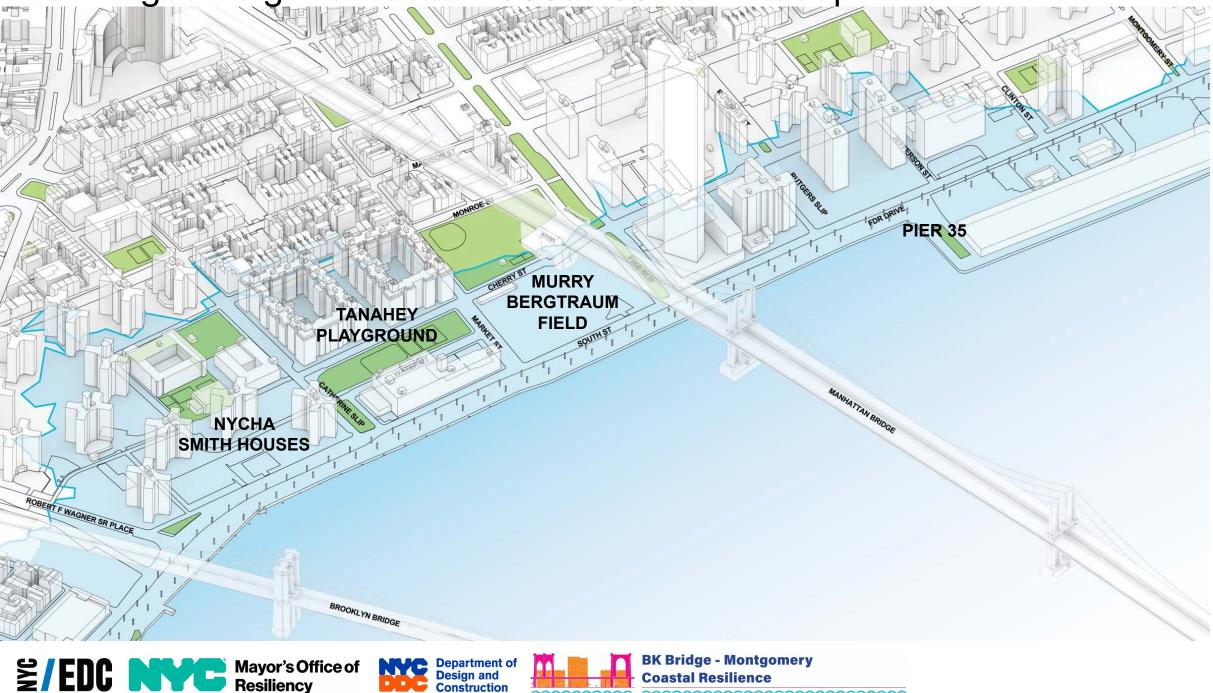


BK Bridge - Montgomery Coastal Resilience



Two Bridges Neighborhood - 2050s 100-Year Floodplain

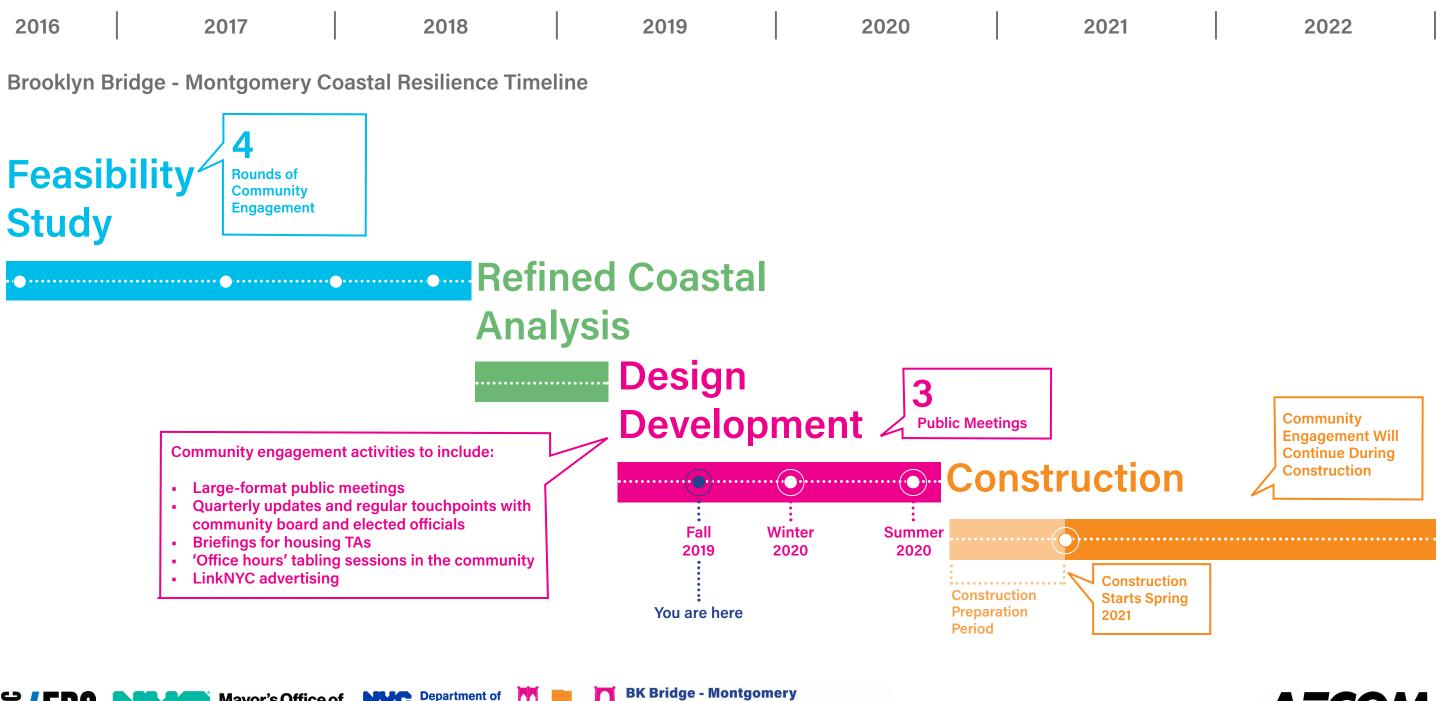
Construction



 $\sim\sim\sim\sim\sim$



2 Project Recap











Coastal Resilience



2 Project Recap

We heard from the Two Bridges community that the project should try to achieve these goals:












BK Bridge - Montgomery Coastal Resilience

Integrate Infrastructure into





Preserve Views + Access



MARKET SLIP

PIKE SLIP



CATHERINE SLIP






BK Bridge - Montgomery Coastal Resilience




RUTGERS SLIP





Distribute Program Equitably



FITNESS PARK

BASKETBALL COURTS

FISHING AREA









BK Bridge - Montgomery Coastal Resilience


AECOM 11

SEATING / OBSERVATION AREA





Integrate Infrastructure into Public Realm



FLOOD REDUCTION









PUBLIC SPACE







Resilience Infrastructure



Raised Platform (Sea Level Rise)



Alignment - Location of Infrastructure











Infrastructure Toolkit

To preserve views and access along the waterfront, the project will utilize an infrastructure toolkit that combines fixed structures with deployable flood gates.

Flip Up Barrier: Sunny Day

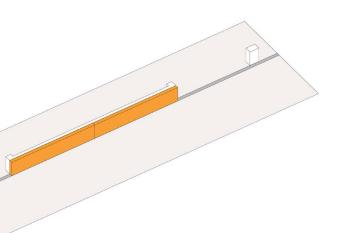
Roller Gates & Fixed Structures: Sunny Day







BK Bridge - Montgomery Coastal Resilience







Infrastructure Toolkit

To preserve views and access along the waterfront, the project will utilize an infrastructure toolkit that combines fixed structures with deployable flood gates.

Mayor's Office of Resiliency

Department of

Design and

Construction

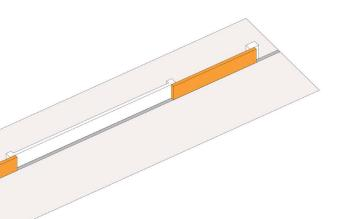
Flip Up Barrier: Deployed

≥/EDC

Roller Gates & Fixed Structures: Deployed

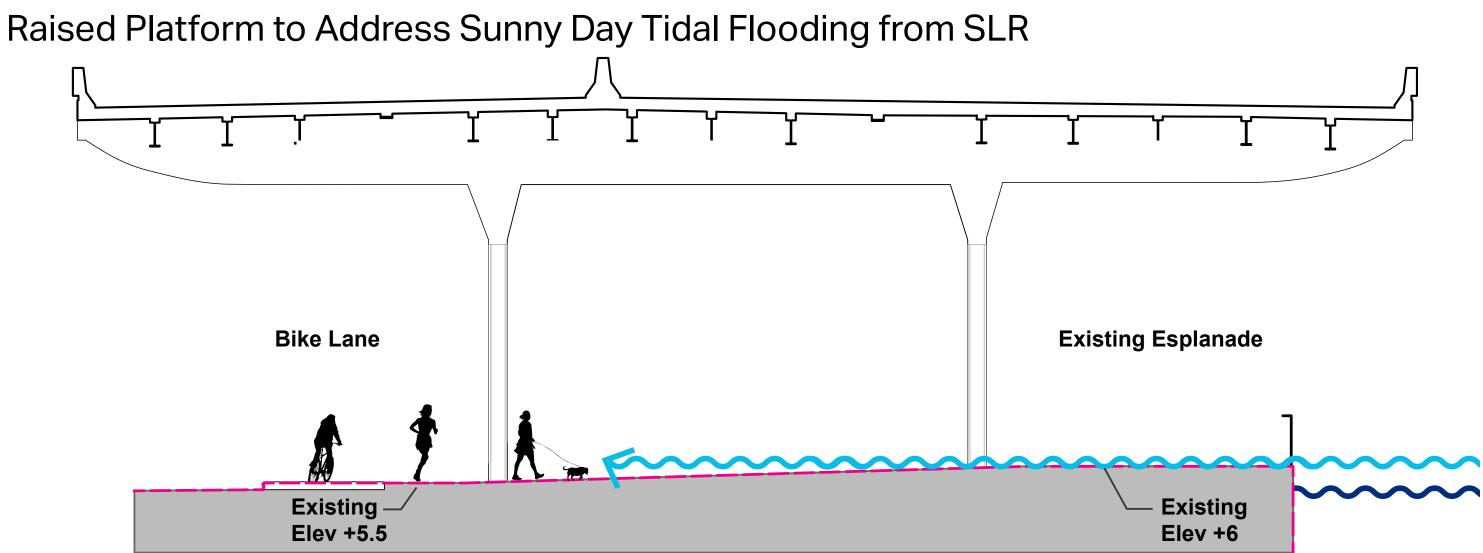
BK Bridge - Montgomery

Coastal Resilience





3 Design Updates



Existing Grade

Future Sunny Day Tidal Flooding

Current sea level





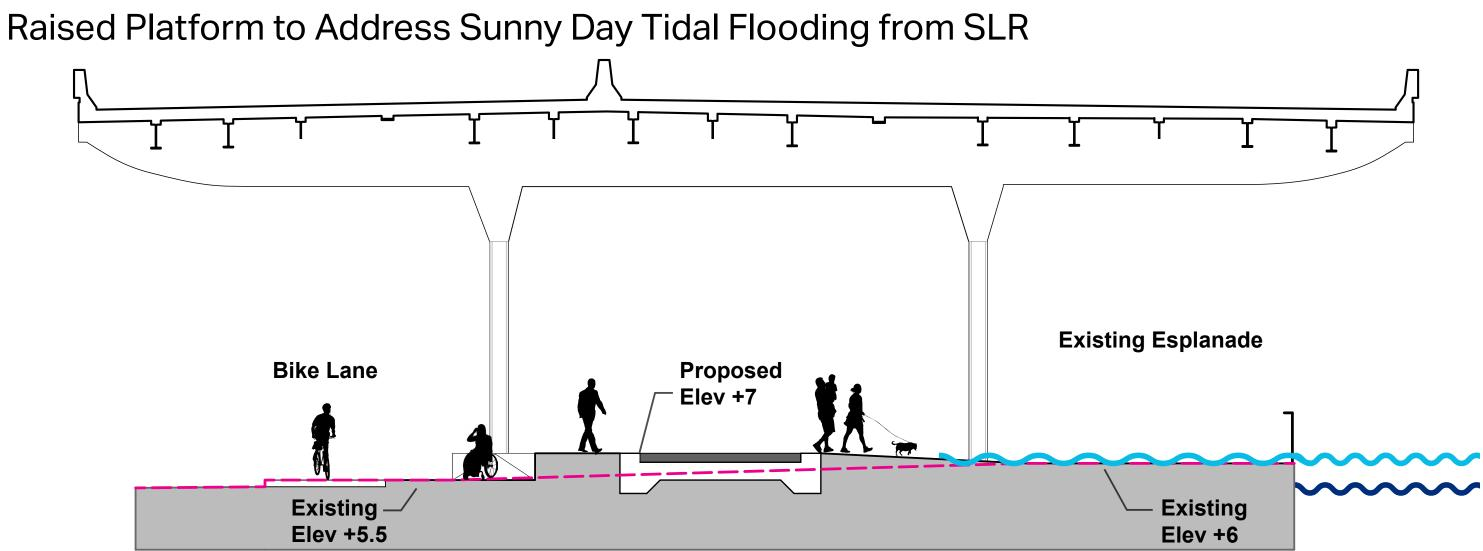


BK Bridge - Montgomery Coastal Resilience

 $\sim\sim\sim\sim\sim\sim$



O Design Updates



Existing Grade

Future Sunny Day Tidal Flooding

Current sea level







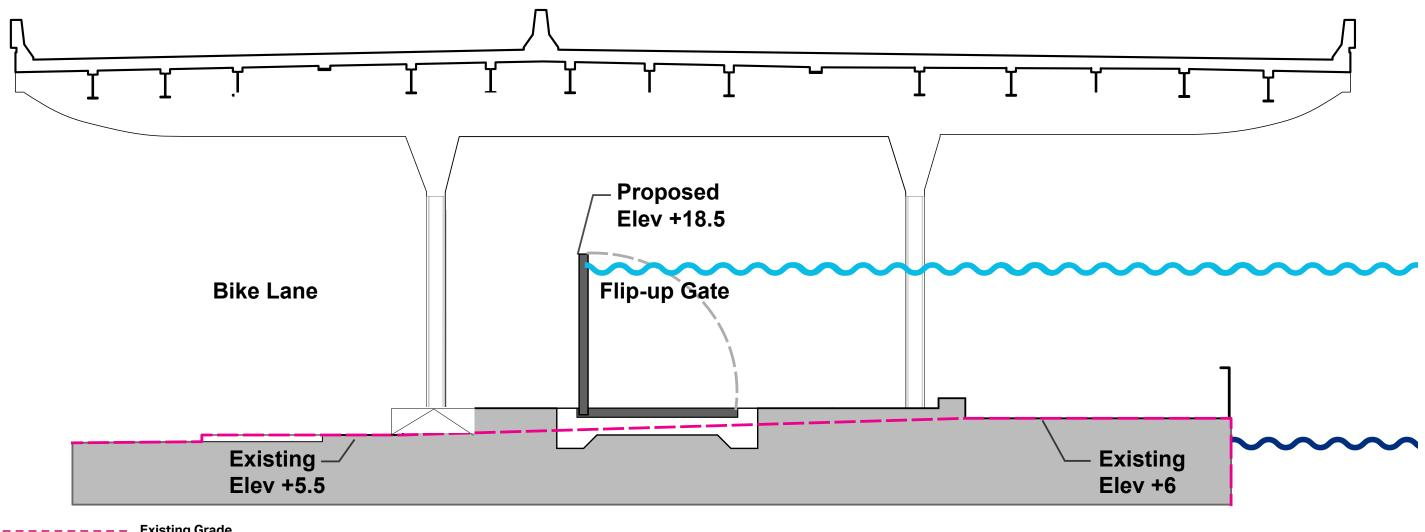
BK Bridge - Montgomery Coastal Resilience

~~~~~~



# **3** Design Updates

## **Deployed Flood Infrastructure**



**Existing Grade** 

2050s 100-year Storm Surge

**Current sea level** 





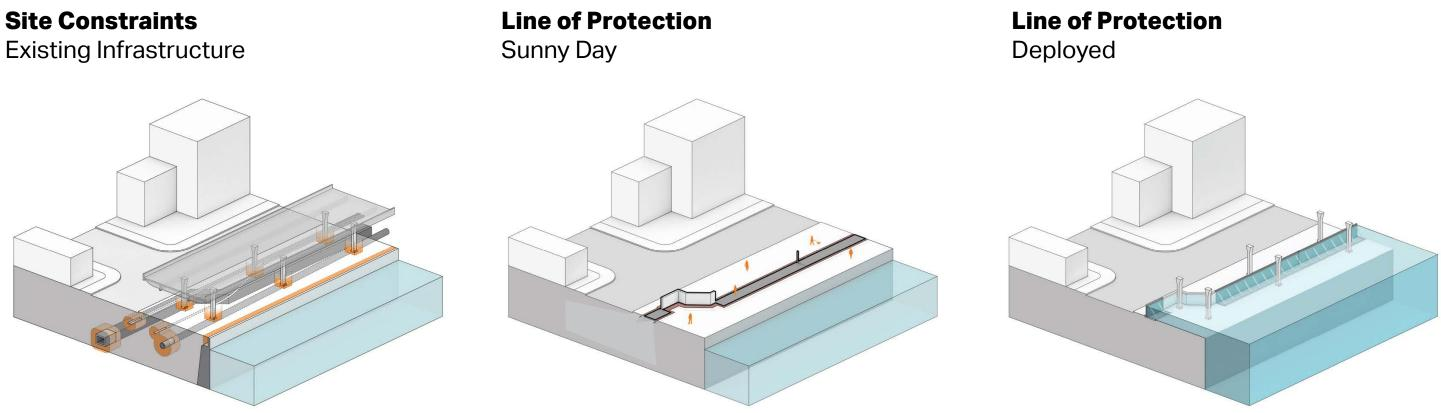


**BK Bridge - Montgomery Coastal Resilience** 



# **3** Design Updates

Flood Protection Alignment - Location of Infrastructure



**BK Bridge - Montgomery** 

 $\sim\sim\sim\sim\sim$ 

**Coastal Resilience** 



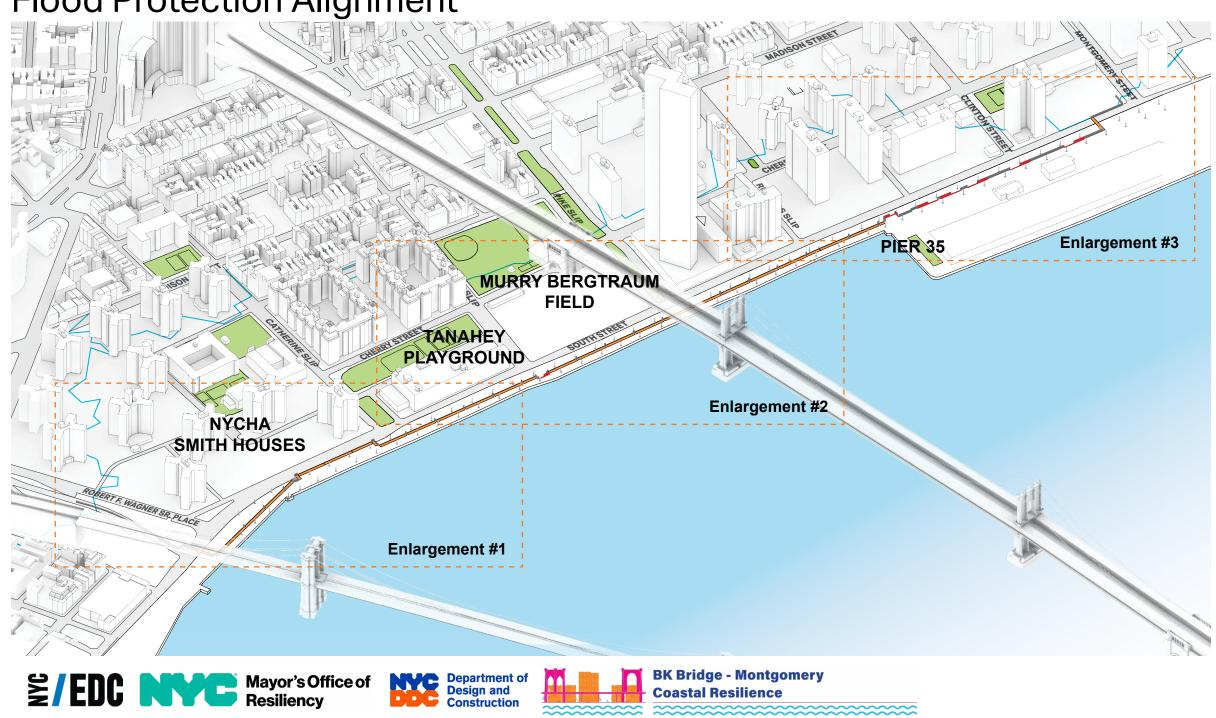








## **Flood Protection Alignment**





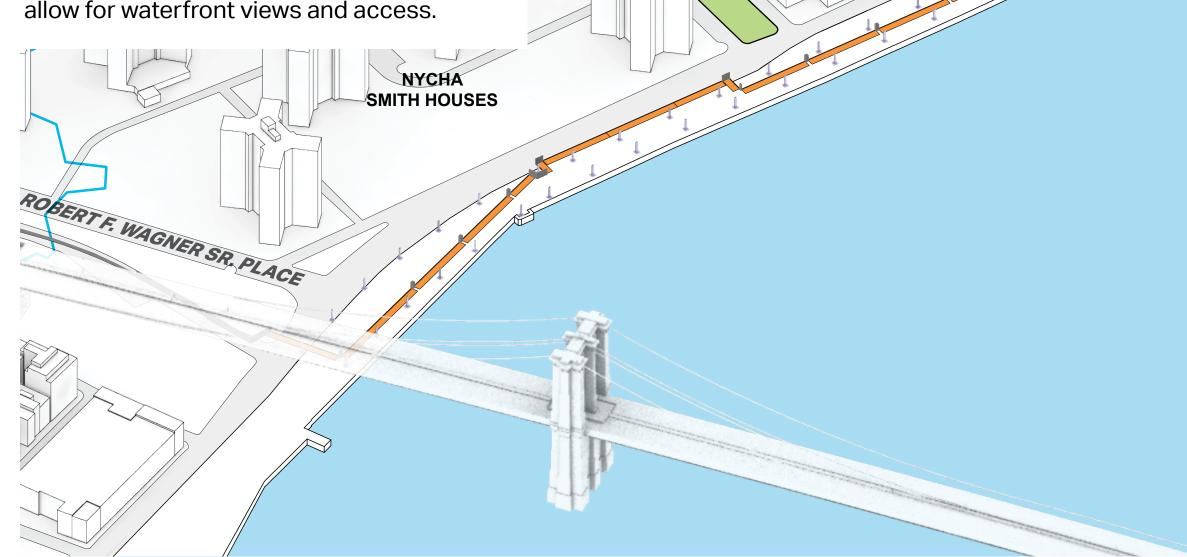


Flip-up Gates

# **O Design Updates**

## **Enlargement 1**

Flip-up gates are used as much as possible to allow for waterfront views and access.









BK Bridge - Montgomery Coastal Resilience

## **AECOM** 21

- Fixed Structure
  2050s 100-year Floodplain
- Flip-up Gates Roller Gates

# **3** Design Updates

## Enlargement 2

TREET

 $\Diamond$ 

Flip-up gates are used as much as possible to allow for waterfront views and access.

Fixed Structure and Roller Gates are used to avoid underground utility conflicts.

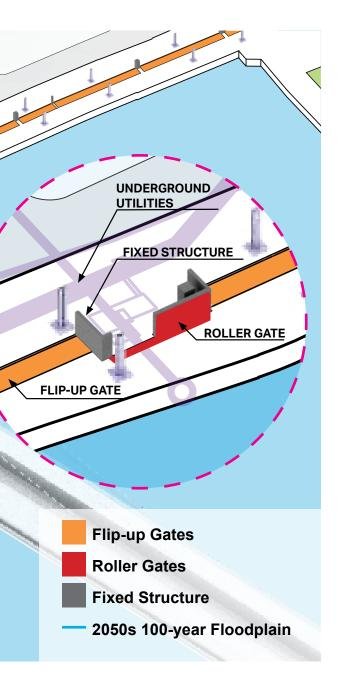






SOUTHSTREE





### AECO 22

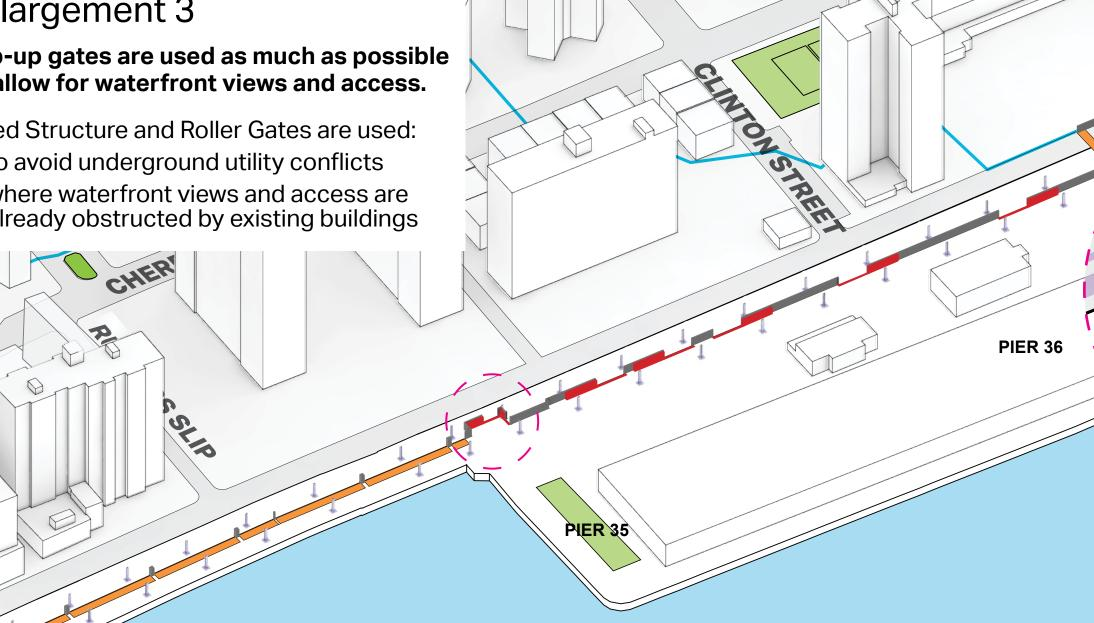
# **3** Design Updates

## **Enlargement 3**

### Flip-up gates are used as much as possible to allow for waterfront views and access.

Fixed Structure and Roller Gates are used:

- to avoid underground utility conflicts
- where waterfront views and access are already obstructed by existing buildings

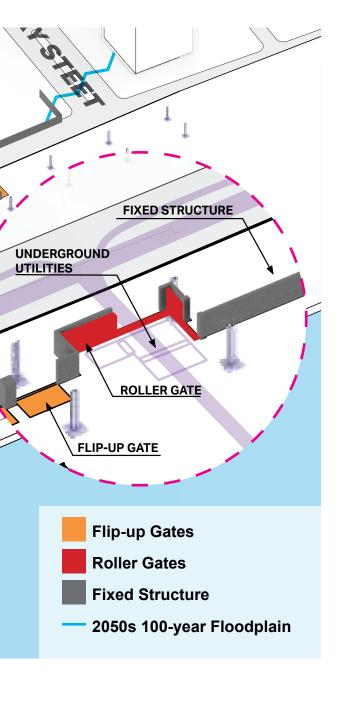








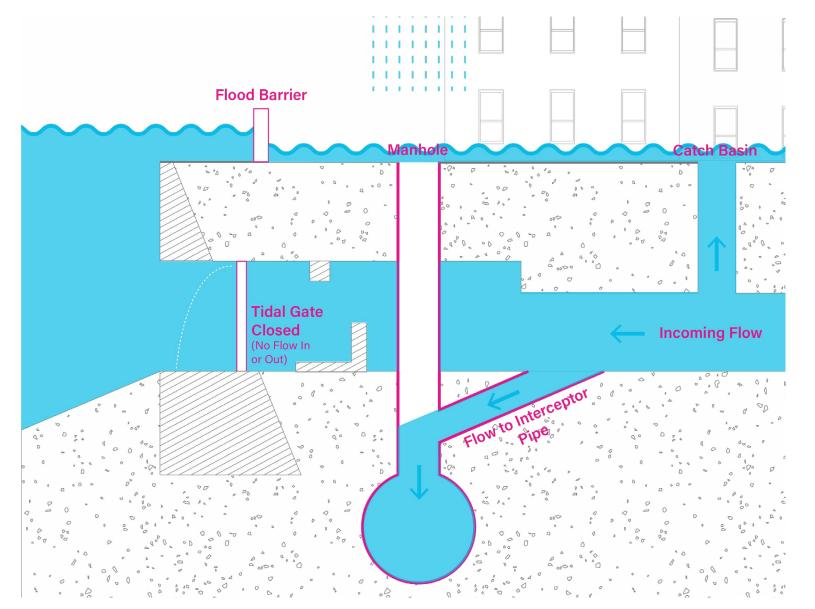
**BK Bridge - Montgomery Coastal Resilience** 







### **BMCR** Without Drainage Intervention



Storm surge and sea level rise decrease the system's ability to discharge, leading to street and basement flooding.





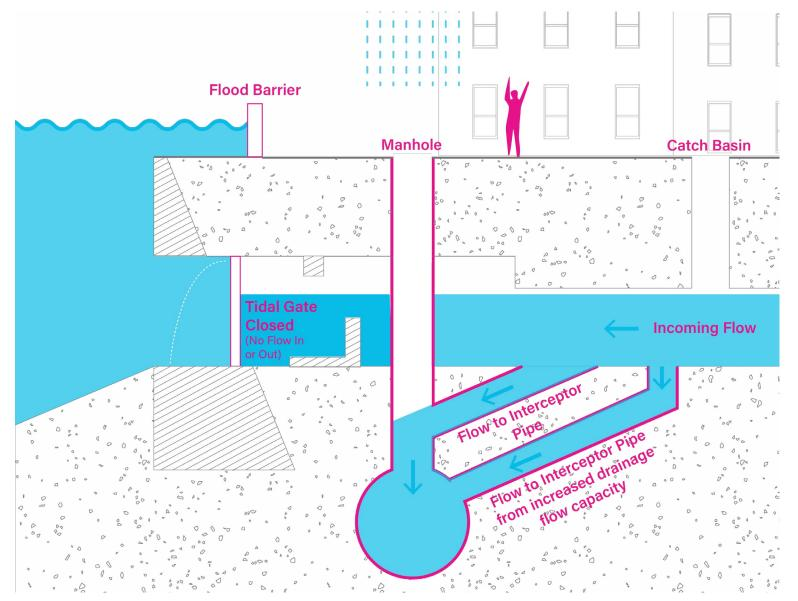








## **BMCR** With Drainage Intervention



The proposed drainage system will allow additional flow capacity to the interceptor pipe, reducing the risk of street and basement flooding.











# **3** Design Updates

The BMCR and ESCR **drainage systems will be connected** so that stormwater flows to the Manhattan Pump Station and gets pumped to and treated at the Newtown Creek Wastewater Treatment Plant.







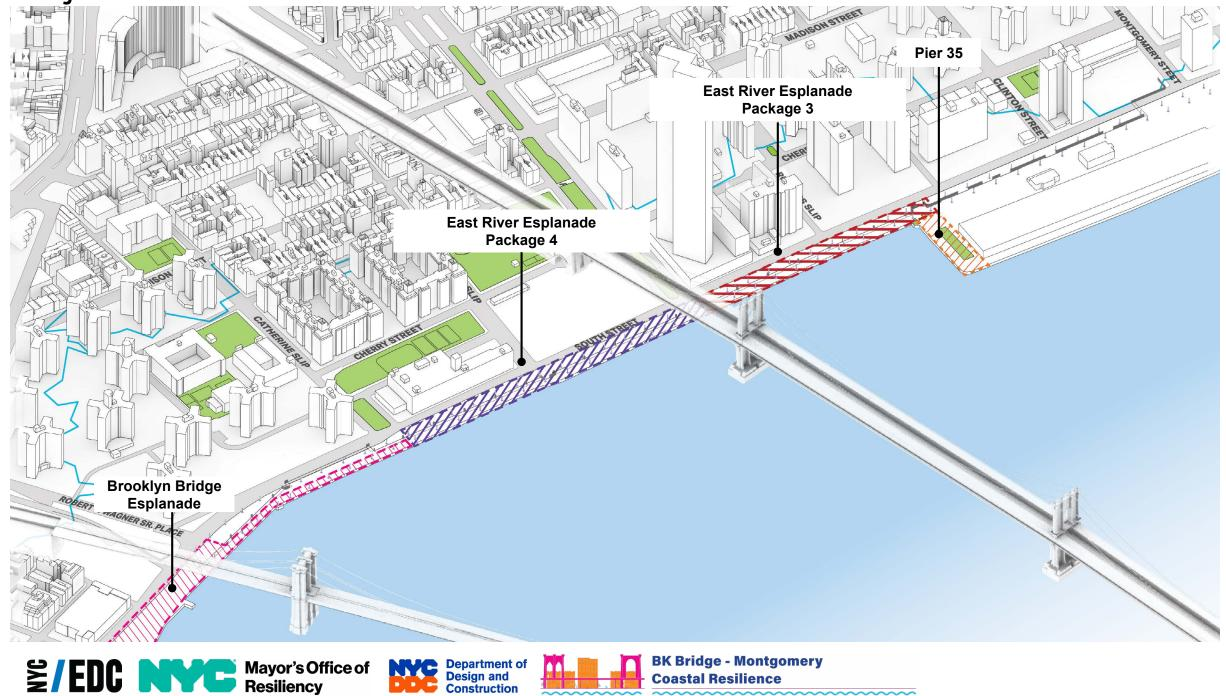
BK Bridge - Montgomery - Coastal Resilience



BMCR South Isolation Gate



## **Project Coordination**







### **Existing and Planned Public Amenities**







### 2016-2018 Community Input















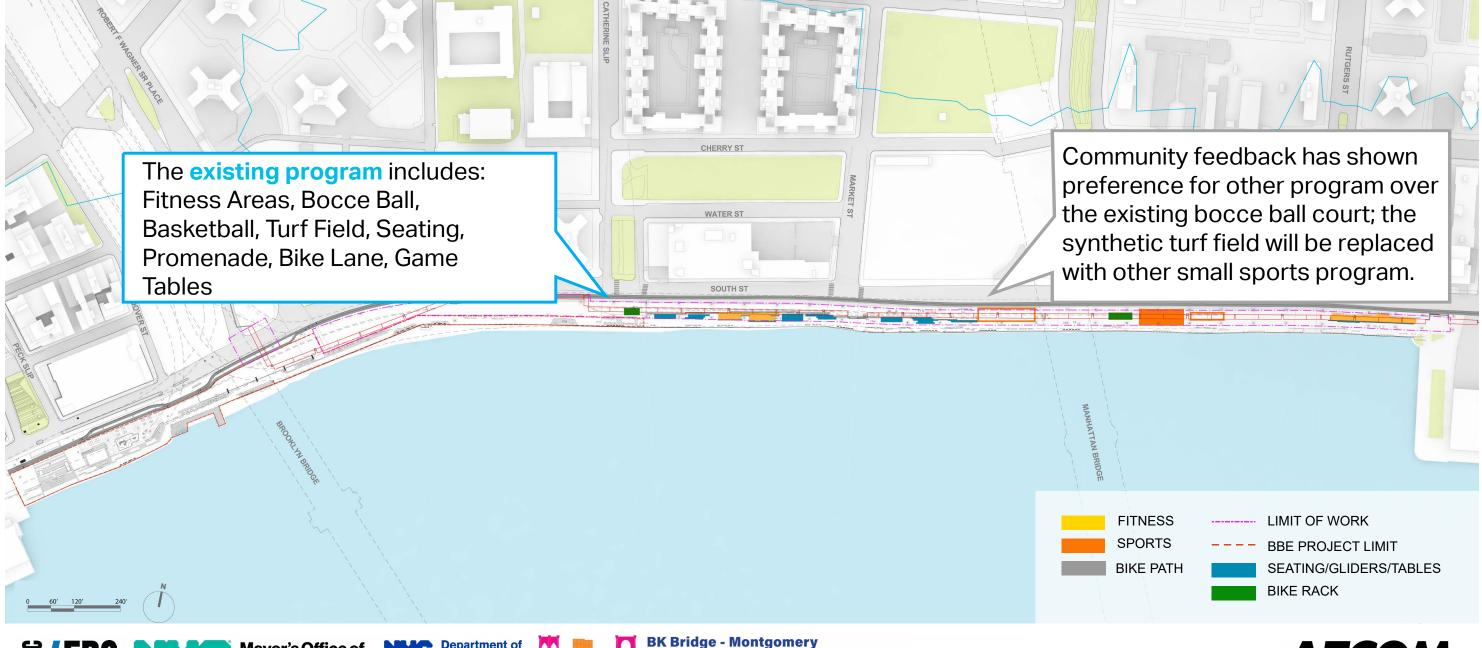
**Coastal Resilience** 

~~~~~~





Impacted Program to Replace or Remove







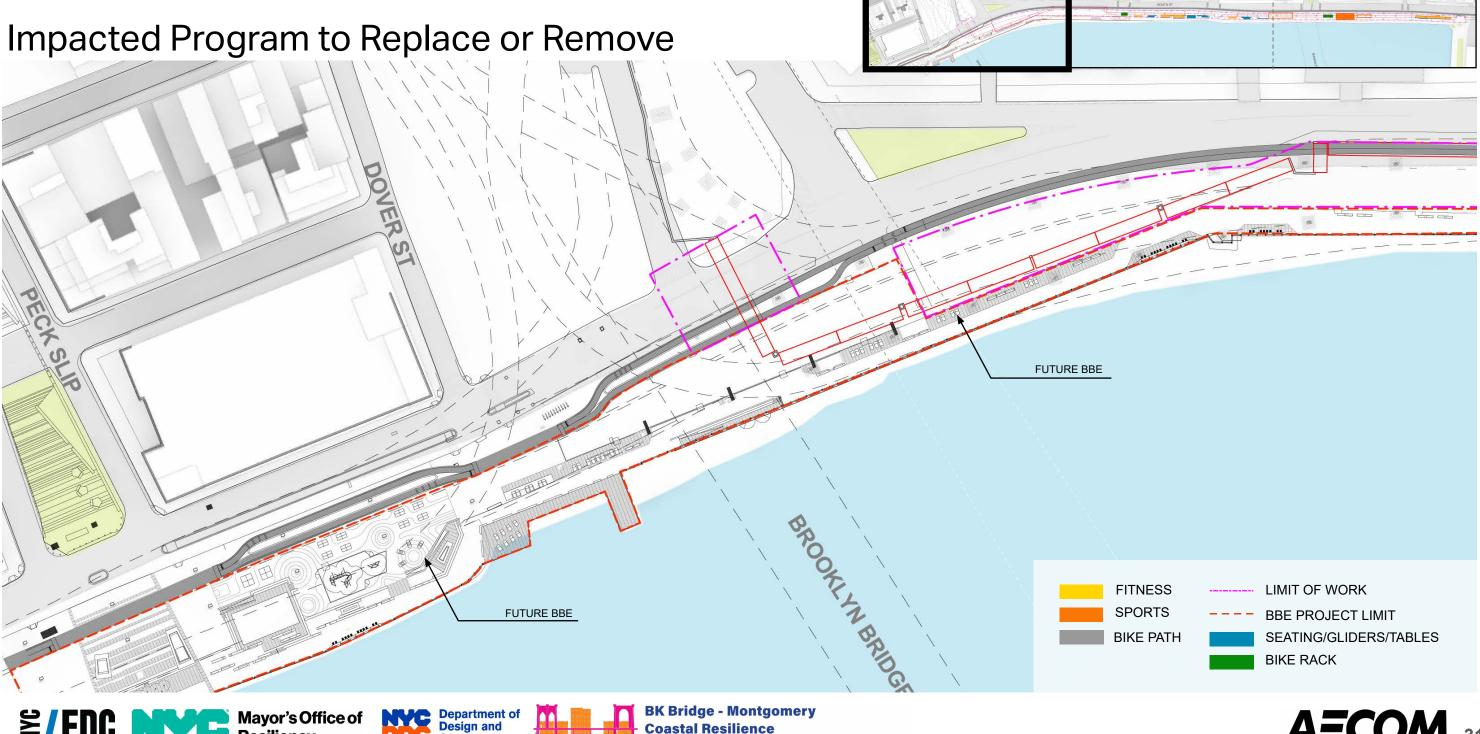




Coastal Resilience







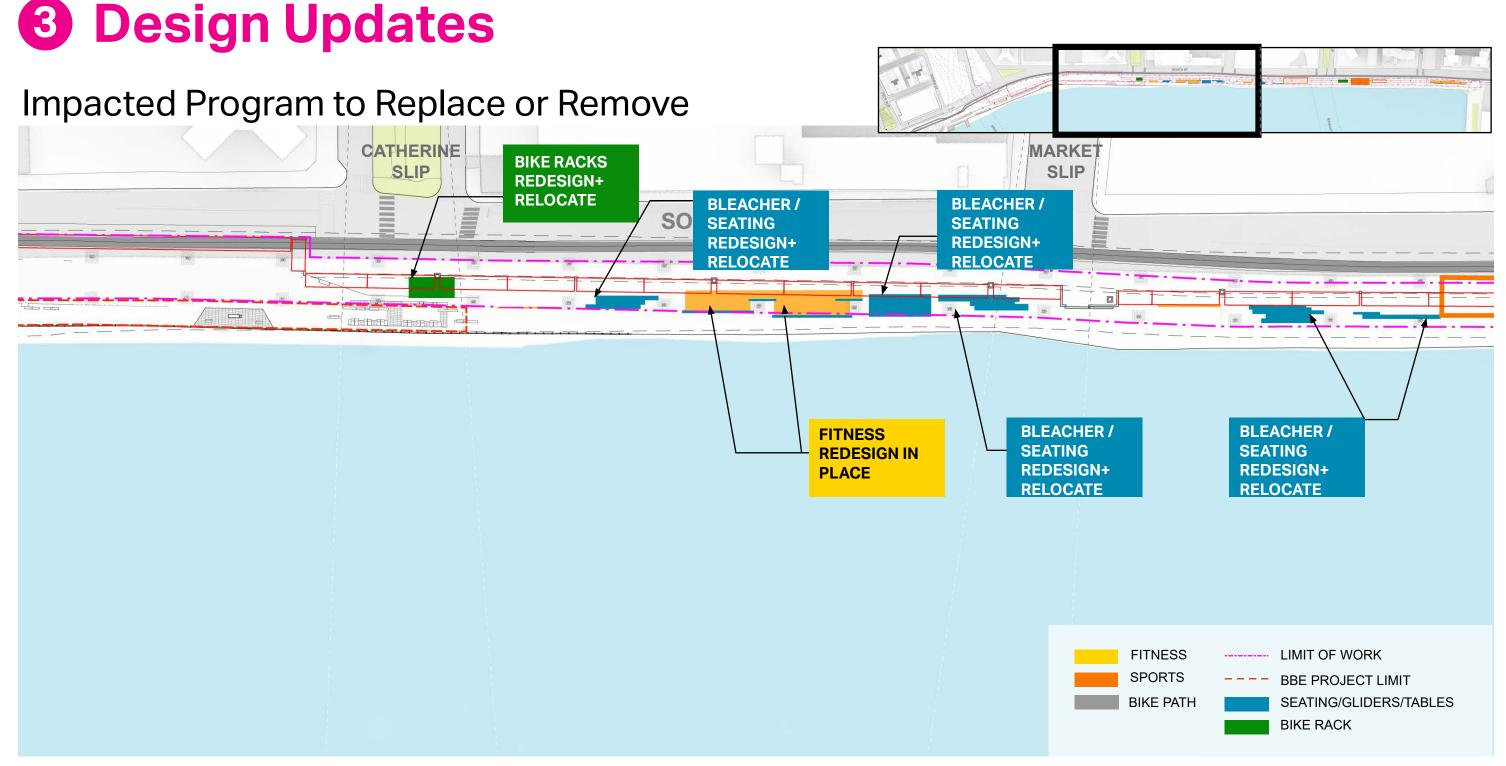
EDC Mayor's Office of Resiliency





Coastal Resilience





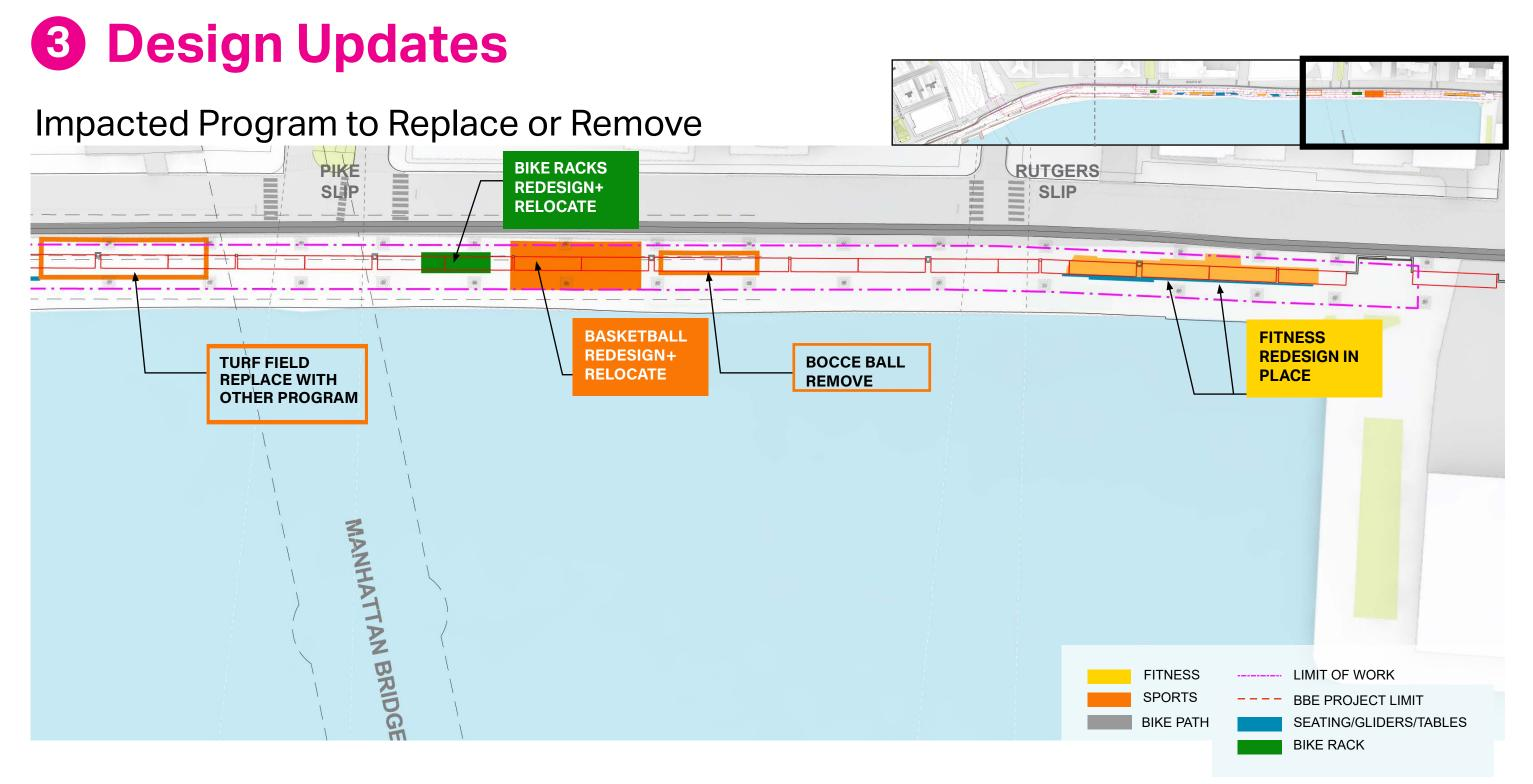






BK Bridge - Montgomery Coastal Resilience









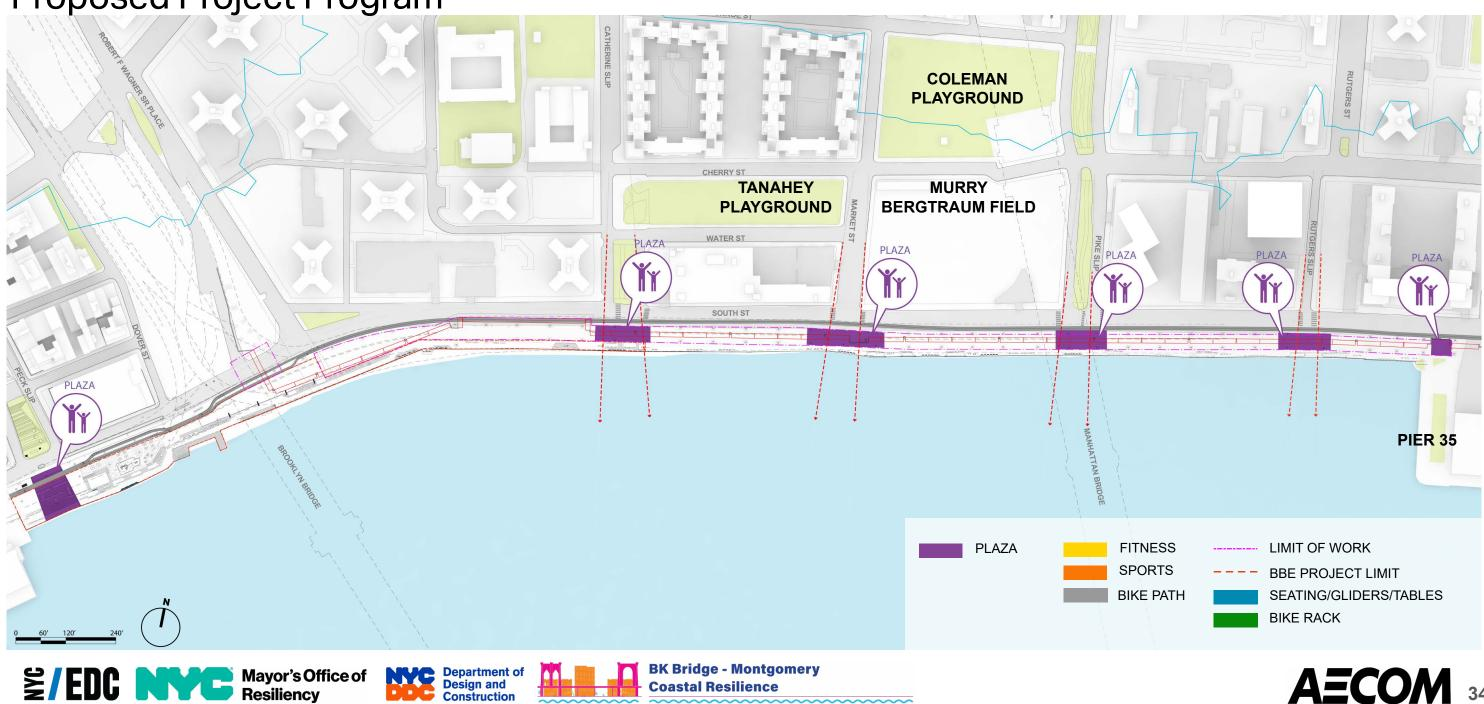


BK Bridge - Montgomery Coastal Resilience





Proposed Project Program







Proposed Project Program

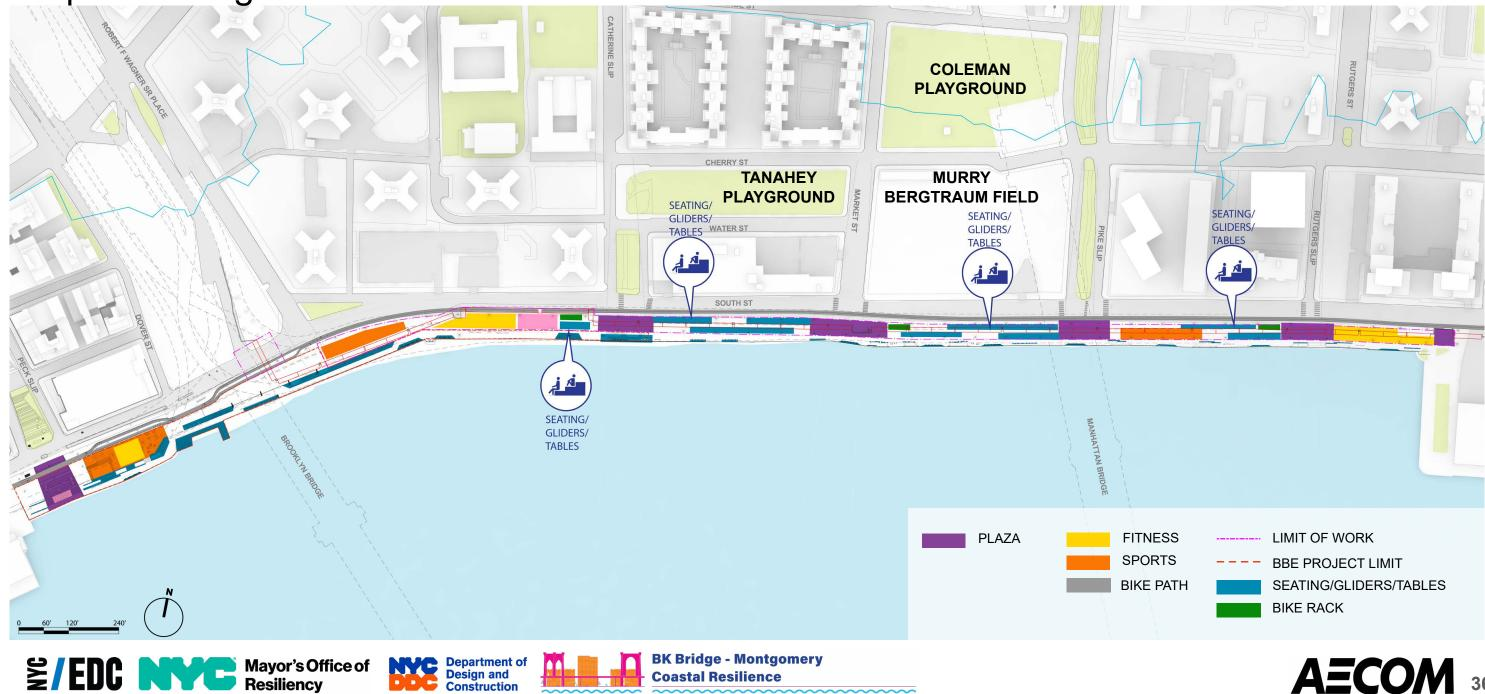


~~~~~~






### **Proposed Program**






### **STAY IN TOUCH:**









**By Mail** 253 Broadway - 14th Floor **In Person** 

## Imcr@cityhall.nyc.gov