

Located on the East River between Peck Slip and Catherine Slip in Manhattan

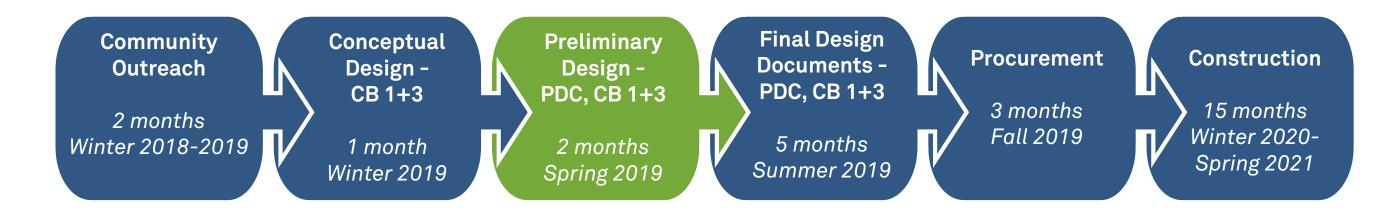
CB 1 Update
April 16, 2019
Starr Whitehouse Landscape Architects and Planners

This project is made possible by a grant from the Lower Manhattan Development Corporation, which is funded through Community Development Block Grants from the U.S. Department of Housing and Urban Development.

Andrew M. Cuomo, Governor • Bill de Blasio, Mayor



PROJECT TIMELINE



- Design to be completed by Fall 2019
- Construction to be completed by Spring 2021

DESIGN GOALS

- Connect inland to the neighborhoods
- Employ resilient and floodable materials
- Provide a continuous esplanade and bikeway
- Minimize pedestrian and bicycle conflicts
- Utilize the site furnishings palette from adjacent built sections of the esplanade

FUNDING

- \$15M US Housing and Urban Development Community Development Block Grant (HUD CDBE) administered by LMDC
- \$6M Office of the Manhattan Borough President, Councilmember Margaret Chin
- Total Budget: \$21M
- Project Size: 1500 LF











City



Neighborhood 1000 FT









EAST RIVER ESPLANADE PROJECTS

Recently completed projects:

- Esplanade between Broad Street and Burling Slip
- Esplanade between Pike Slip and Pier 35

Ongoing development projects:

- Esplanade between Catherine and Pike Slips
- Pier 42 in East River Park









ADJACENT PROJECTS IN DESIGN AND CONSTRUCTION

LMCR - Two Bridges Project:

- Planned flood protection from the Brooklyn Bridge to Montgomery Slip
- Exact alignment to be determined concurrent with esplanade design

Reconstruction of Peck Slip (by DPR):

Completion planned in late 2020

Tin Building Reconstruction:

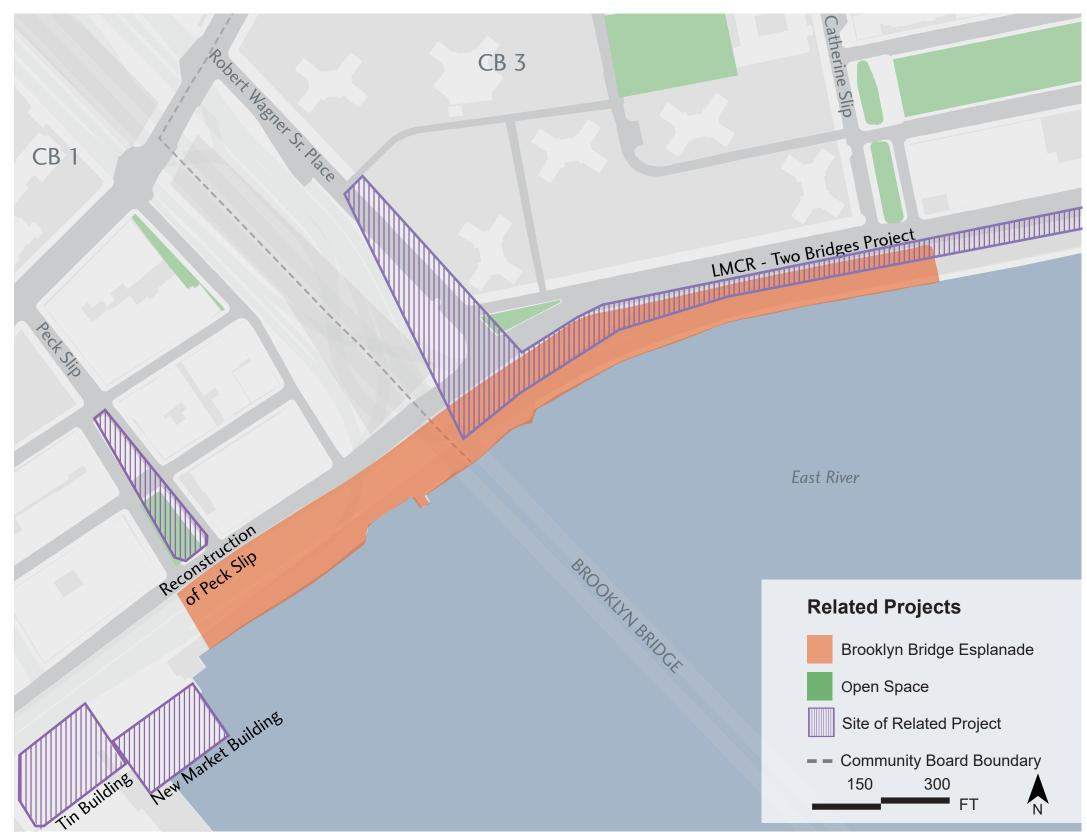
Renovated building to open in 2020

New Market Building:

 Demolition in Q2 2019; no current design plans

Interim Flood Protection Project (by NYCEM):

• Installation 2019
























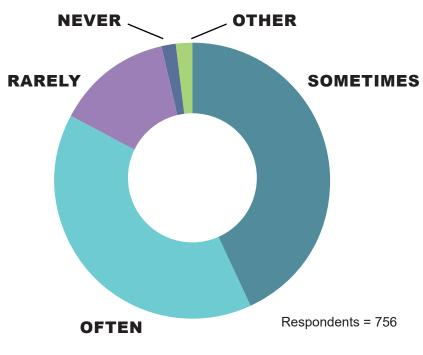




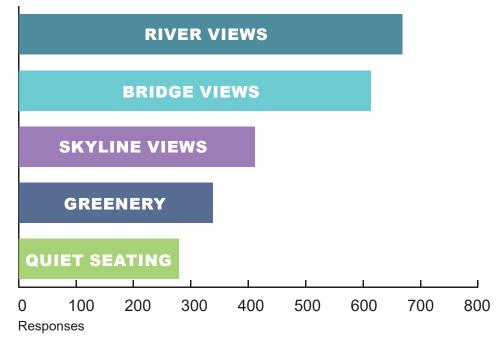








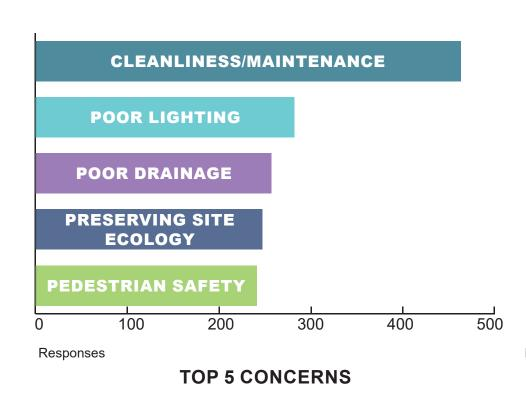





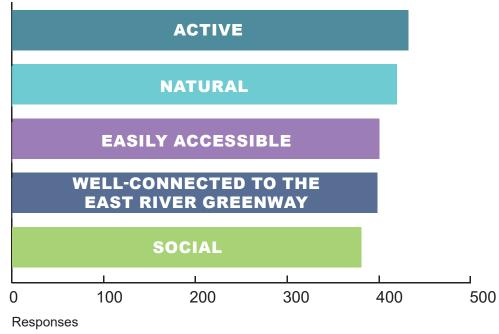
HOW OFTEN DO YOU VISIT THE BROOKLYN BRIDGE ESPLANADE?

TOP 5 CURRENT USES

TOP 5 FAVORITE ELEMENTS







TOP 5 PREFERRED ENHANCEMENTS

TOP 5 RESPONSES: THE REDESIGNED ESPLANADE SHOULD BE...






SAMPLE COMMUNITY RESPONSES

- "The Esplanade needs to address the enrichment of children, parents, and elderly."
- "A place for recreation, views and community spaces where you can bike, walk, take in the view, etc."
- "Would love to see something cultural, with increased green space."
- "The connection to South Street Seaport should be emphasized."
- "Better separation between bikes and pedestrians."
- "Integrate with flood protection thoughtfully."



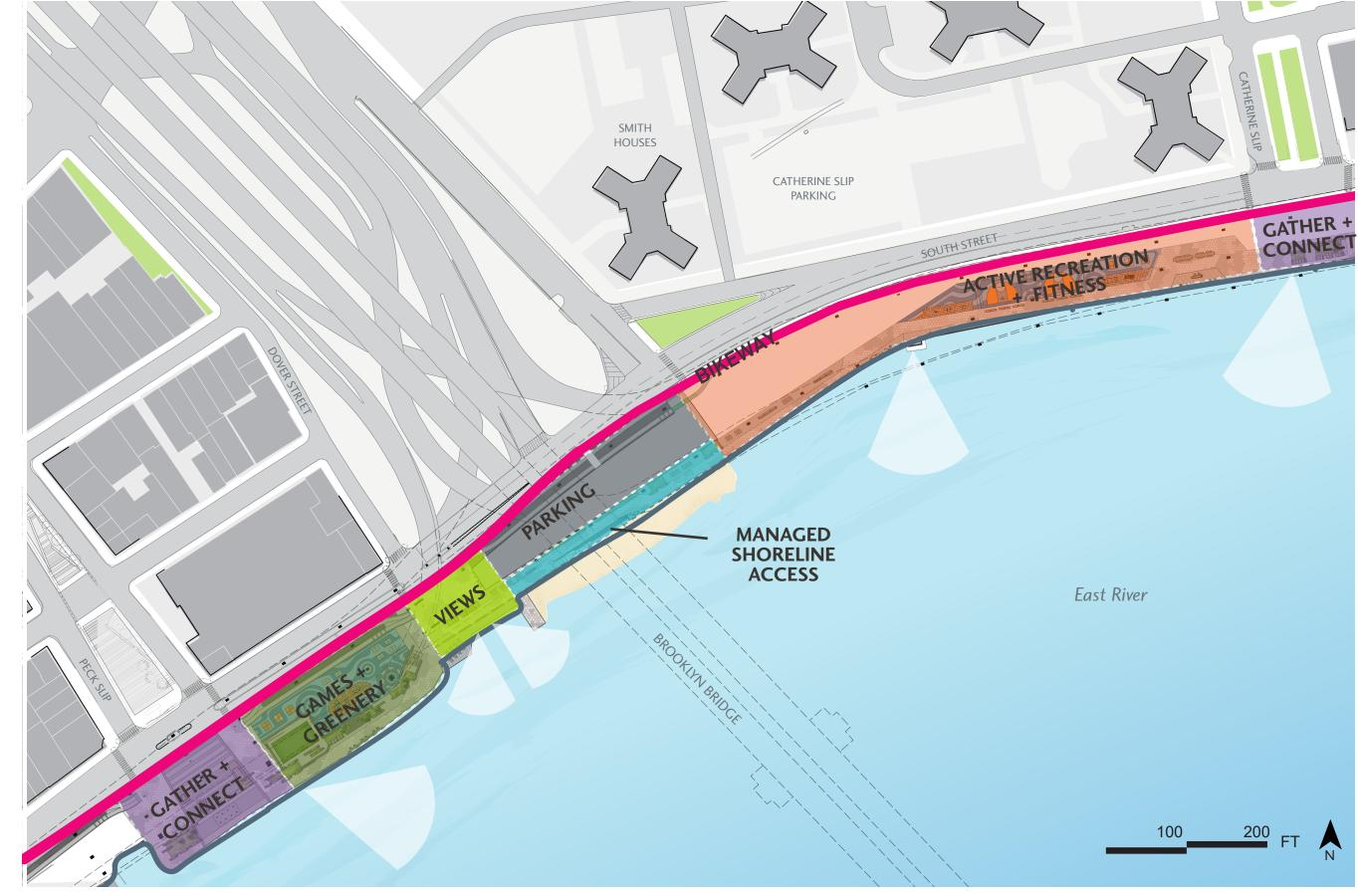




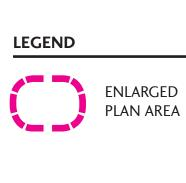


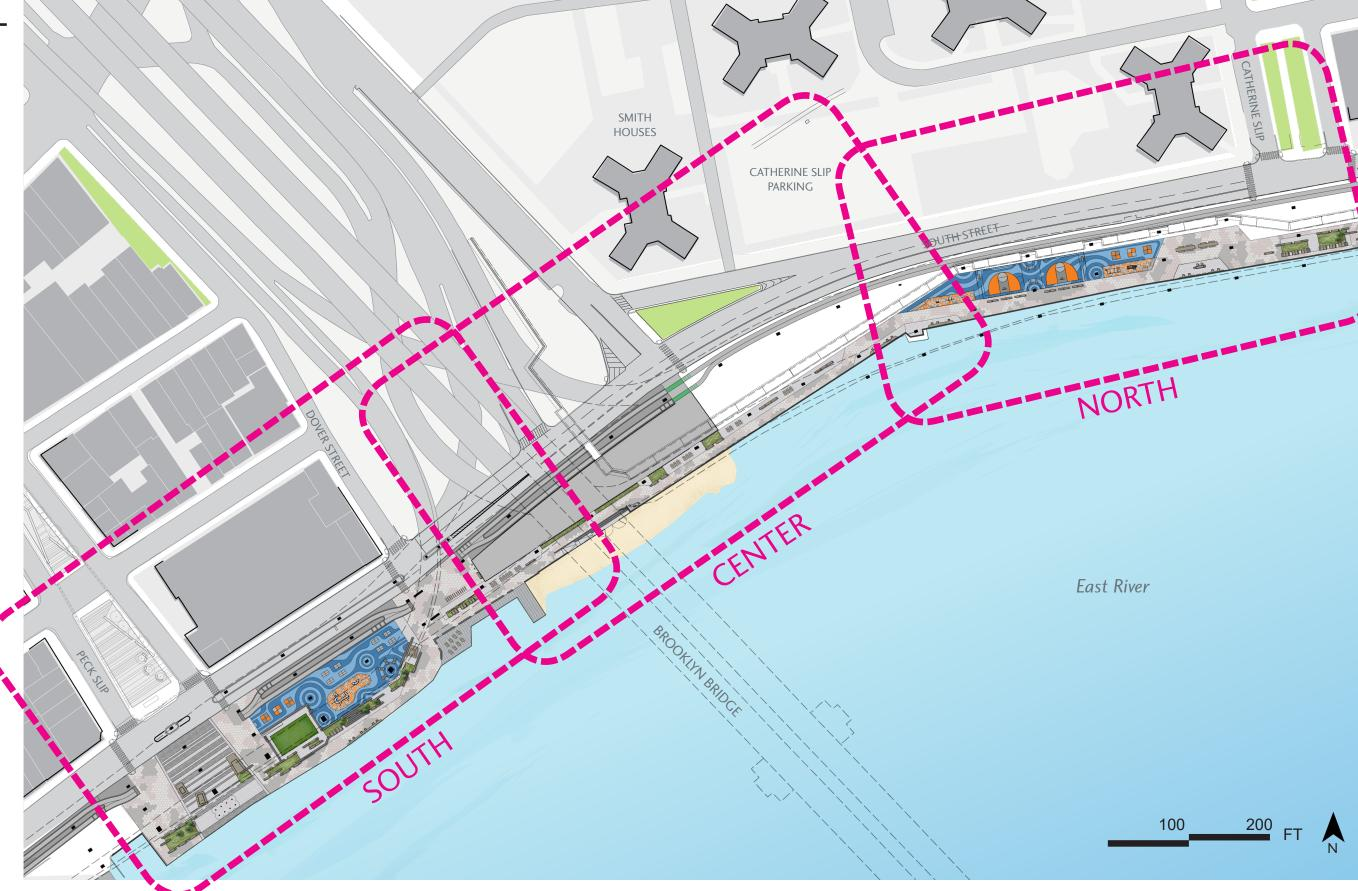








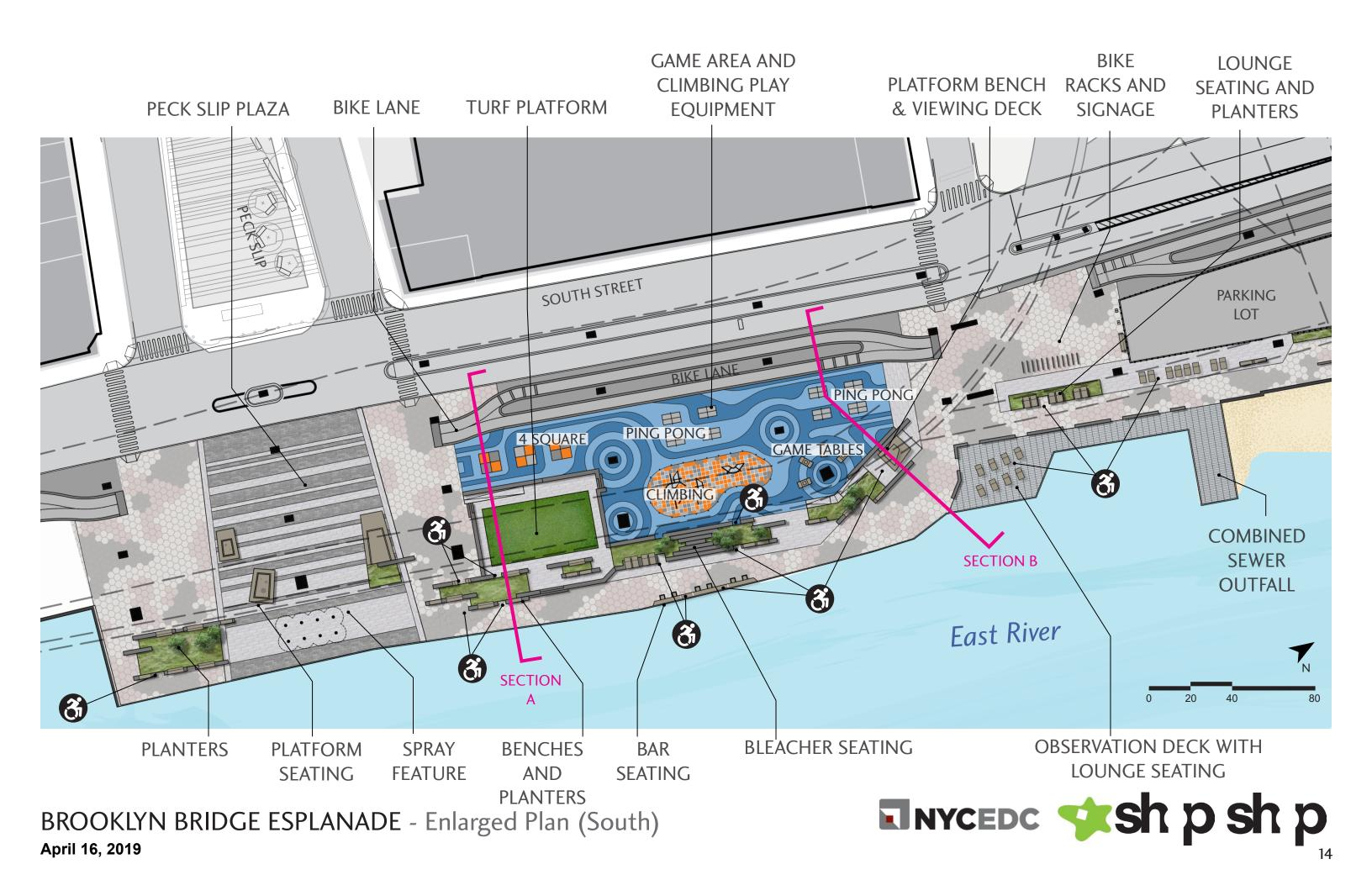


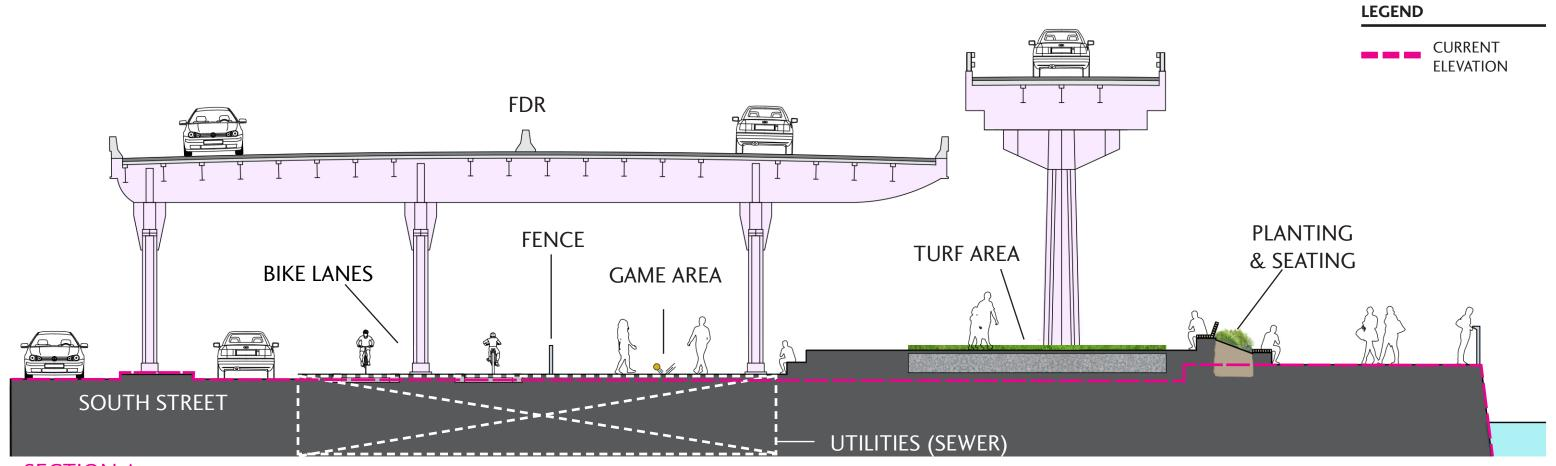




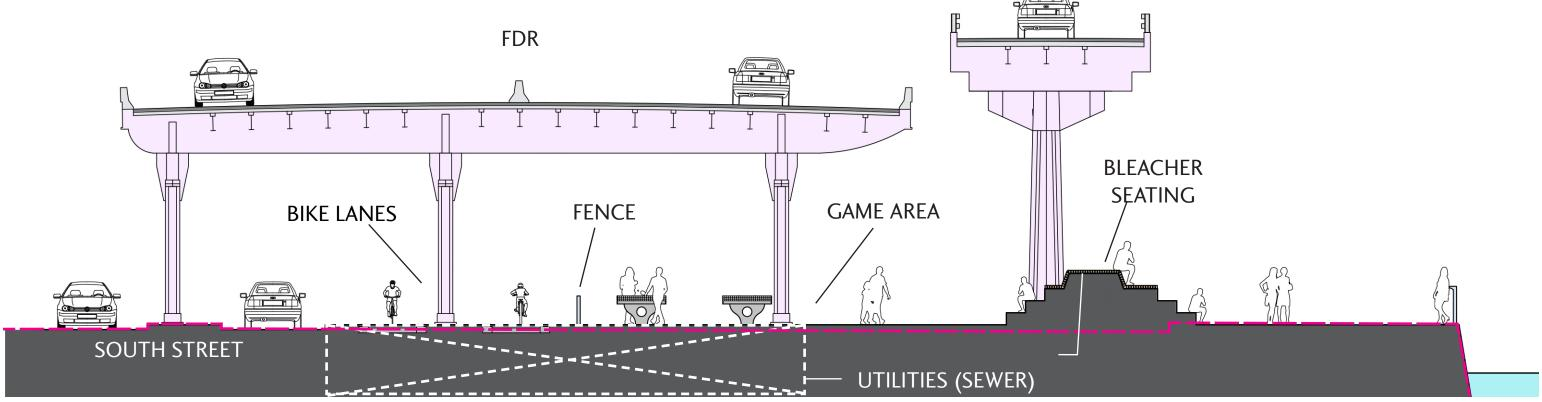








SECTION A



SECTION B

NYCEDC



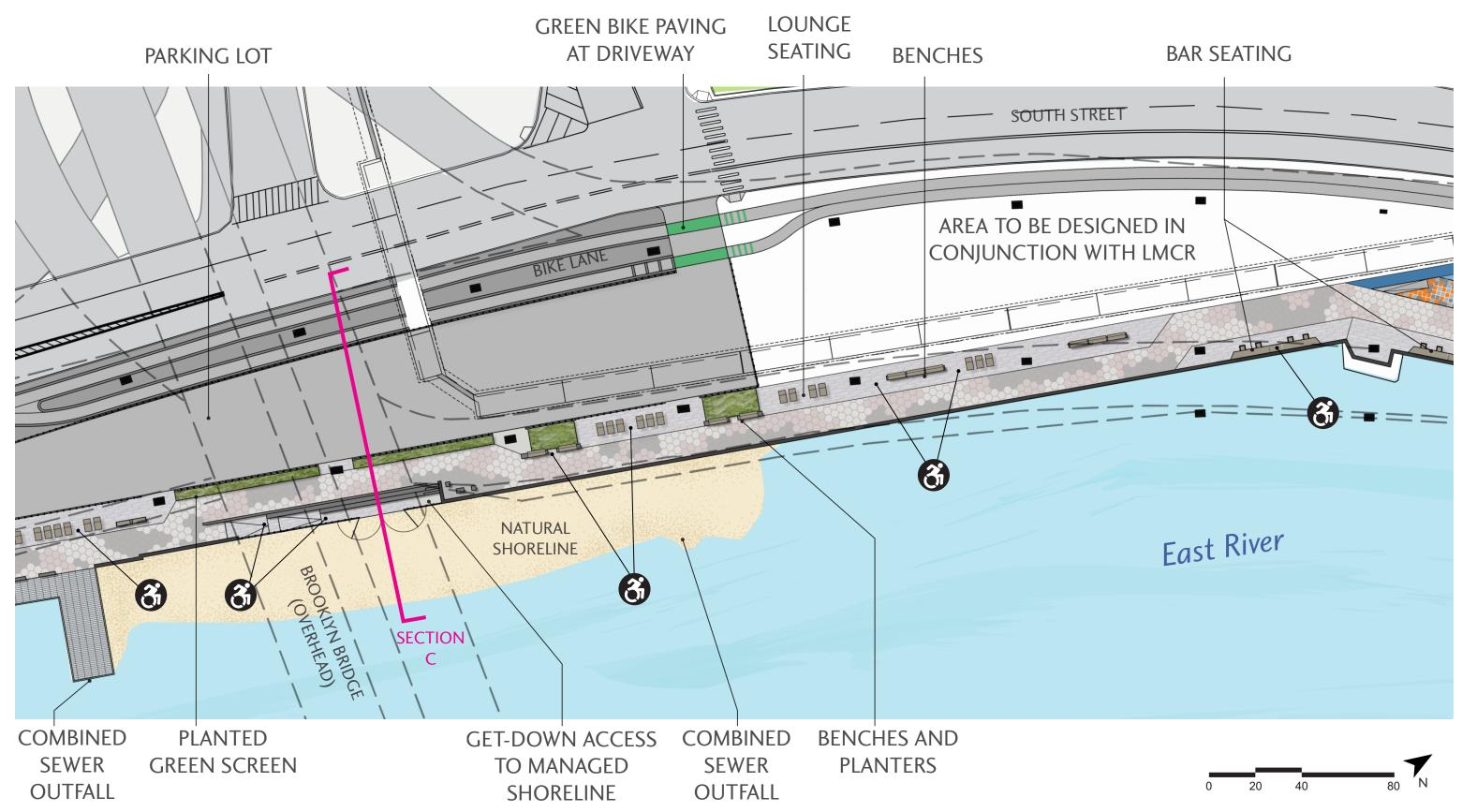








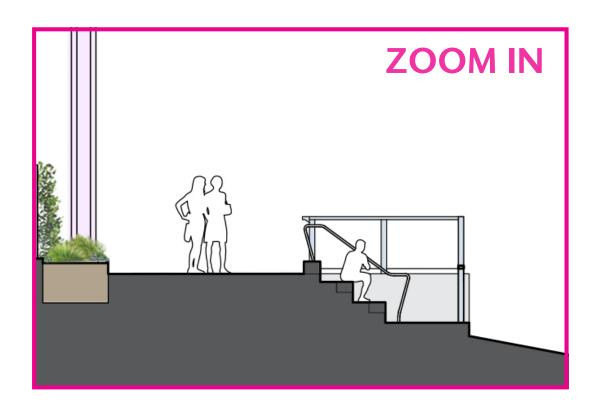


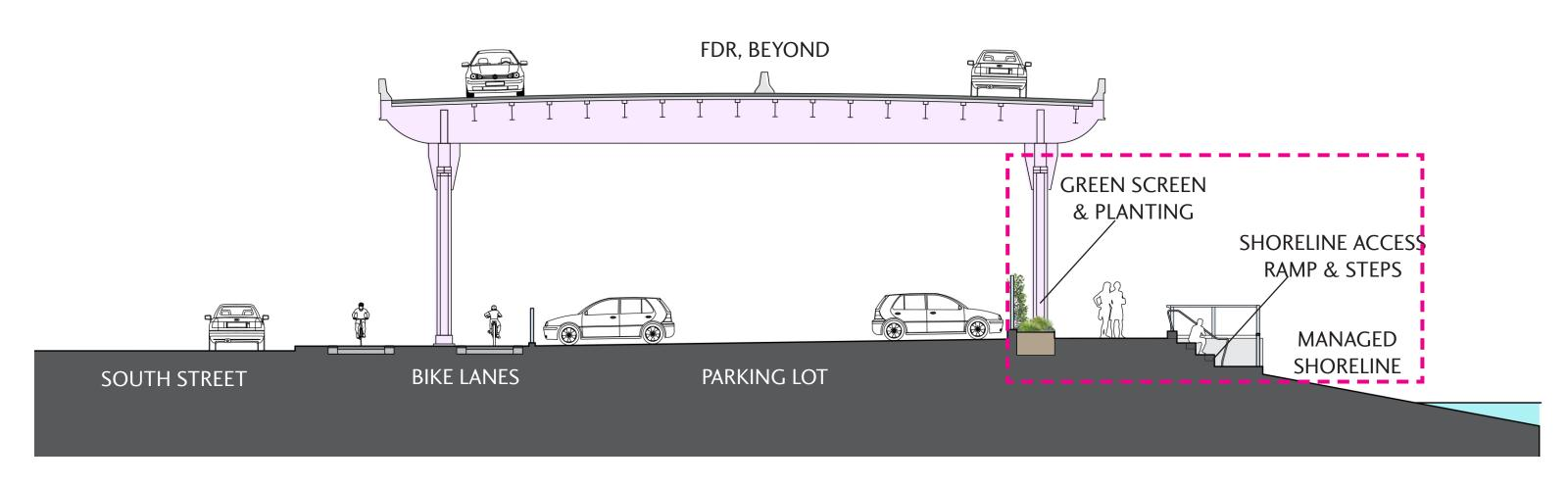


BROOKLYN BRIDGE ESPLANADE - Enlarged Plan (Central)
April 16, 2019









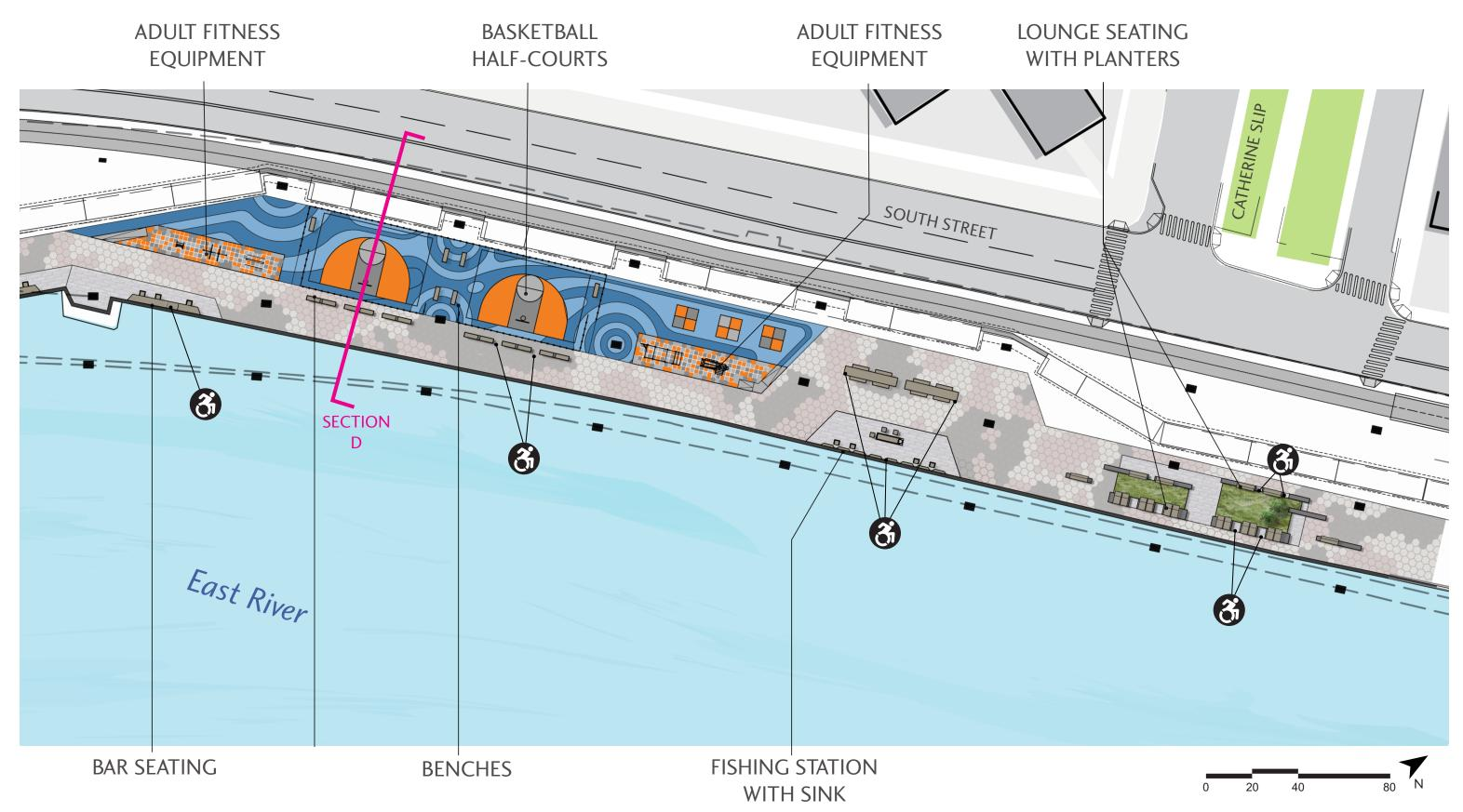






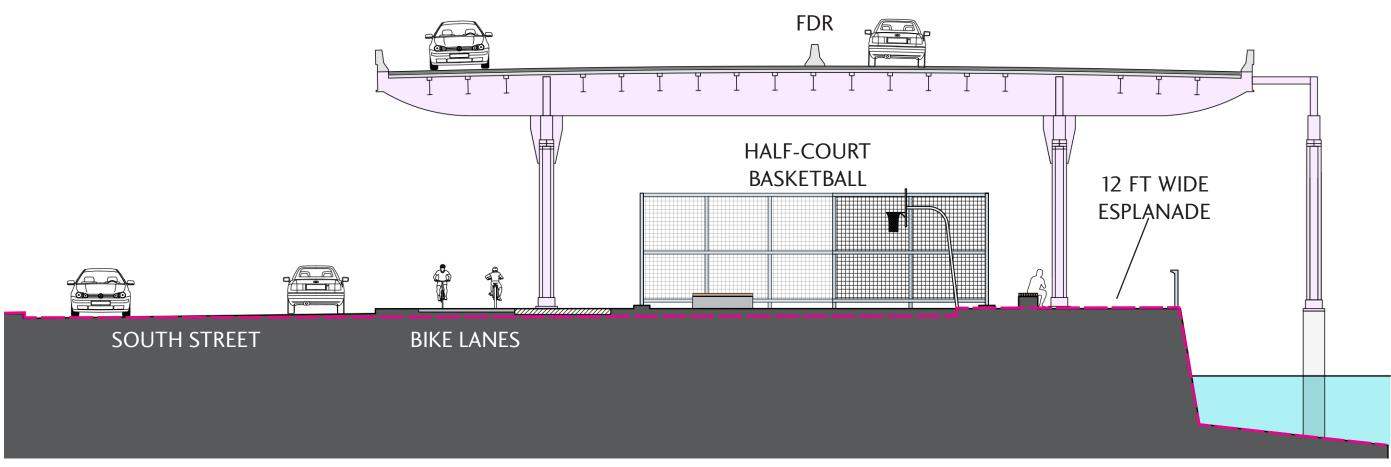












SECTION D









